



Issue D - 100% Concept Design
Date 25/10/2021
Prepared By
Chris Tidswell, Principal
Valerie Ostermann, Associate
Jonny Nguyen, Associate
Kelsy Pearce, Landscape Architect

Arcadia Sydney
Jones Bay Wharf, Lower Deck, Suite 76
26-32 Pirrama Road, Pyrmont NSW 2009
P 02 8571 2900
E sydney@arcadiala.com.au
arcadiala.com.au
@arcadialandarch
Arcadia Landscape Architecture Pty Ltd
ABN 83 148 994 870

Front Cover: Frenchs Forest, Nandi Ave Image Credit: ARCADIA Landscape Architecture

We respectfully acknowledge the Traditional Custodians of the lands where we live and work. We acknowledge their unique ability to care for Country and deep spiritual connection to it. We honour Elders past, present and emerging whose knowledge and wisdom has and will ensure the continuation of cultures and traditional practices.

// Landscape Vision

Design Significance // Landscape Vision

Objective

The endangered ecological corridor -Duffy's Forest Community is listed by the NSW threatened species scientific committee and forms part of the Priority 1 Wildlife Corridor. This wildlife corridors link two or more of the four largest bushlands areas in Northern Beaches. These corridors have been majorly disturbed through road infrastructure and urban development and no continuous corridor now remains. Many fauna species within the Reserve are limited to their population and healthy growth as a result of Wakehurst Parkway and urban growth fragmentation. Warringah natural area survey Vegetation History and Wildlife Corridors, 2005, Warringah Council.

This vision aligns with additional data collected across the engagement, where "natural" and "nature" were the most common words captured, and Native Flora and Fauna the number 1 theme, topic or story that participants wanted to see expressed in the park. Parks for People - Phase 1 What we Heard Report, JOC Consulting for DPIE.

With this ecological significance in mind, the project aims to prioritise the protection and enhancement of the Duffy Forest Corridor as per the Northern Beaches' Plan of Management.

Threatened Bushland Reserves (DFEC North) Plan of Management 2008, Warringah Council.

Objectives:

- To conserve biodiversity and maintain ecosystem function
- To provide for the restoration and regeneration of the land
- To provide for community use of and access to the land in such a manner as will minimise and mitigate any disturbance caused by human intrusion
- To assist in and facilitate the implementation of any provisions restricting the use and management of the land that are set out in a recovery plan.
- To ensure the ongoing ecological viability of the land by protecting the ecological biodiversity and habitat values of the land, the flora and fauna (including invertebrates, fungi and micro-organisms) of the land.
- To protect the aesthetic, heritage, recreational, educational and scientific values of the land.
- To restore degraded bushland which enable existing plant and animal communities to survive in the long term
- To protect bushland as a natural stabiliser of the soil surface

Legend

Vegetated zones

Urban Development

Wildlife Priority 1 corridor

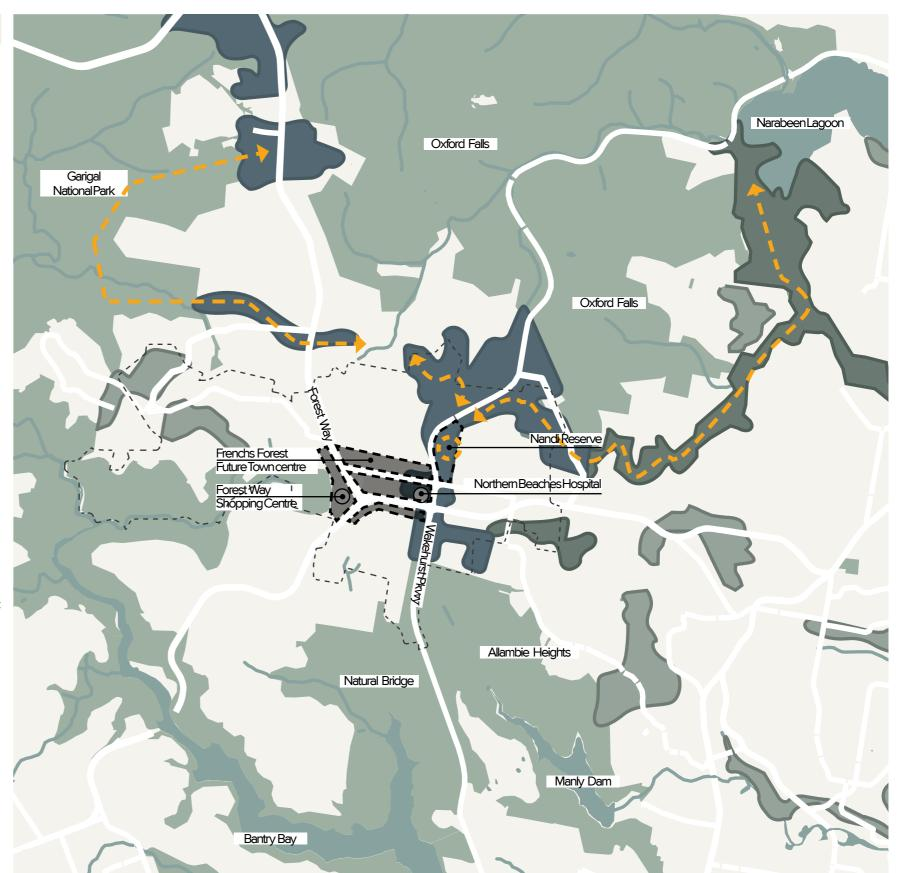
Wildlife Priority 3 corridor

Wildlife Priority 2 corridor

Waterways and creeks


□ ■ Wildlife Corridor signifcant connections

[]] French Forest Suburb



Design Principles // Landscape Vision









Healing Country

- Protect environment by incorporating raised elements in areas prone to soil saturation
- Ensure and enhance nesting sites, tree hollows or other animal habitats
- Ensure good practice seed collection from a wide
 range of plants
- Promote creek regeneration
- Ensure long term preservation of tree assets using introduction of suitable species which enhance Duffy Forest Ecology.
- Bush revegetation to be enhanced and rehabilitate to encourage fauna movement across the wider green corridor.
- Improve irrigation and drainage across the site to mitigate large flood events and utilise rainfall.
- Protect endangered flora and fauna and provide rehabilitation which enhance these habitats.

Designing with Ecology

- Implement bridges, causeways or crossing over creeks and gullies to protect natural waterway
- Incorporate boardwalks in areas prone to soil saturation to protect environment
- Encourage cultural burning strategies to regenerate the land. Subject to further consultation with RFS and specialist consultants
- Increase bush regeneration
- Introduce fauna crossings to allow reconnections of fauna habitats for cross breading and seed dispersal across corridors
- Design with existing trail pathway
- Mitigate future fragmentation

Activating and Educating Users

- Enhance social values throughout trails
- Activate interaction through bush tucker education
- Encouraging educational in walking track for all ages
- Introduce a walking multi-use interpretive trail which educate on points of interest throughout the site
- Creating a journey of environmental experiences
- Providing spaces for people to reconnect with themselves, community, and nature
- Promote space for knowledge sharing
- Promote nature play through interaction with flora, fauna and waterways

Safety

- Creating safe outdoor environments through low impact design with contours and natural elements
- Allow for ease of accessibility during emergency situations
- Utilising existing entry points and creating new entry off Frenchs Forest Road East to facilitate additional points of entry fo future community growth in Frenchs Forest town Centre.
- Provide well-maintained and safe spaces that equitably support active and passive recreation

Cultural Engagement // On Garigal and Gameraygal Country

Information shared on this page, acknowledges Indigenous Design Consultants - Balarinji and Local Knowledge holders.



Design Team Collaborators

By connecting with local First Nations knowledge holders in a reconciliatory process of collaborative design, the ancient spiritual significance of this site can be celebrated. Consultation with Balarinji and local knowledge holders aims to deliver outcomes that are specific to place by translating the deep local Inarrtaive through collaboration with the community. This consultation process has prioritised key outcomes and themes from a community perspective to ensure that Aboriginal Cultural Design Principles and concepts of 'Country' are expressed through the design process and result in open spaces. Every part of Country is significant in Aboriginal Culture – history isn't Country – getting people tosit on Country, stop and listen and connect all the time – is so important for non-Aboriginal people to understand. - Adam Byrne Balarinji Report, 2021.



Core Indiegous Team Collaborators BALARINJI







Bush to Bowl



Guringai Aboriginal Tour Guringai Tribal Link Aboriginal Corporation



Wannangini Pty Ltd



Koori Kinnections



Aboriginal Education Consultative Group

Core Team

Arcadia Terroir TTW Synergy Trails Balarinji Place Partners

Expert Team

Trail Care Centre for Universal Design Firesticks Alliance Toolijooa BellRinger

The stakeholders as a whole spoke of ways to Welcome and Acknowledge the Country and convey the message that the spirit of Country still remains today.

Connection to Country // On Garigal and Gameraygal Country

Information shared on this page, acknowledges Indigenous Design Consultants - Balarinji and Local Knowledge holders.

Garigal and Gameraygal Country

The land we now call Sydney lies within the sacred lands of the Gadigal or Gameraygal (Cameraygal or Gai-mariagal) people. With acknowledgement of the groups of the Guringai people and the Wanangini people.

Due to contentions of traditional custodians around the area where the park is located, a focus on country, specifically in Saltwater and Sandstone Country was recognised was more appropriate.

Frenchs Forest and Wakehurst Parkway is known to some knowledge holders for its walking tracks used by the Gameraygal people and a place surrounding creeks and rivers which feed into the ocean. The interconnectedness of the water ecosystems signifies the area as Saltwater, Freshwater and Sandstone Country.

Connected to waterways
that lead to the ocean, which
travel through Tall Tree,
Wetlands and saltwater
ocean ecosystems that all

Culture is a living Culture

- Philosophies that dictate Aboriginal Life needs to be evident in design outcomes of both parks
- Build cultural awareness and connection with country, which acknowledges the on going Aboriginal community continue to pra

Connection to Country

- Country is everything.
- Country is passed from oral tradition from generation to generation.
- Country has multiple purposed and functionalities
- Those who call that country home have responsibilities for it

Healing Country

- Responsibility to heal and care for country
- Country is connected by a continuous, ever changing web of ecosystems that all give life to one another.

Country Dictates Dynamic

- Country dictates how it should be used and experienced
- The form of Country is dynamic and changes from season to season, but there are constraints in functionality. The environment is its own determinant.
 Where there are seasonal or naturally occurring events, people adjust and adapt to Country.
- Nature is the constant.



// Landscape Concept



Scale 1:4000 at A3 9



Scale 1:4000 at A3

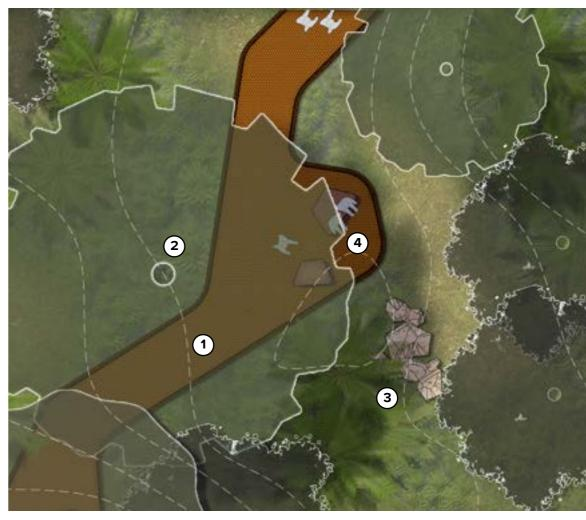
Footpath Typology // Raised Boardwalk

Legend

- Raised FRB Boardwalk

 Proposed path to retain existing trees within path
 - Raised to allow for water flow and protection of existing roots
- Revegetation of Sandstone heath Mallee or North Sydney Exposed Sandstone
- Revegetation of Coastal Gallery Rainforest & Sandstone Gully Forest
- Break out rest zone off path with Informative signage (To be located in existing clearings)















Scale 1:50 at A3

Footpath Typology // Raised Boardwalk



Artist's Impression

Footpath Typology // Informal Decompacted Gravel Pathway

Legend

- Proposed path to weave around existing trees
 - Path to work with contours and grades
- Re-vegetation and rehabilitation of Sydney Exposed Sandstone
- Revegetation of Coastal Sandstone heath mallee



Footpath Typology // Informal Decompacted Gravel Pathway



Artist's Impression

Footpath Typology // Steps and Gravel Path



Artist's Impression

Water Interface Typology // Bridge

Legend

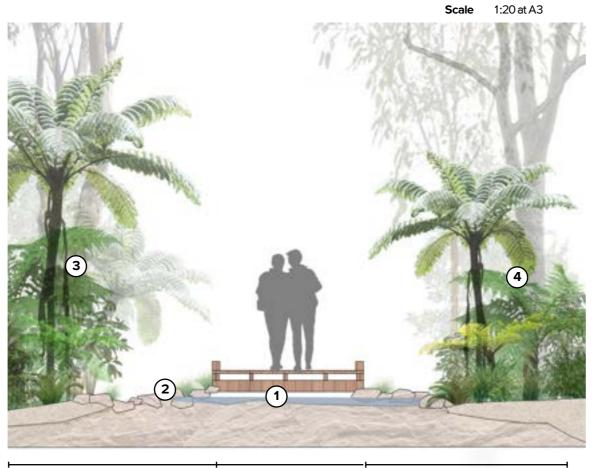
- 1 Raised Bridge with kerb rail and rocks to water interface
- (2) Gravel or concrete connection path
- Revegetation of Coastal Gallery Rainforest
- Revegetation of Sandstone Gully Forest

Toolijooa Creek Rehabilitation Case Study Exemplar

Toolijooa was contracted by St Hilliers to carry out revegetation and maintenance weed management. The project was separated into 9 different stages varying in size. Each stage had varying degrees of weed infestations prior to the commencement of the project. Aside from stage 1, the channel was cleared to a notable extent. Clean top soil was installed in all cleared areas by civil contractors.

Planting zones were separated into 5 sections: terrestrial, upper bank ephemeral, lower bank ephemeral, in-stream aquatic and rock armour.

- 1.0 Primary removal of exotic weed species 2.0 Following earthworks, erosion control was undertaken by installing jute matting into lower ephemeral zones and through wide in stream sections in stages
- 3.0 Mulch was installed through the terrestrial zone and upper bank ephemeral zone throughout channel.
- 4.0 Top soil was installed into voids in rock armoring in the creek line.
- 5.0A mix of remnant and imported soil was hand placed into appropriate gaps in preparation for planting.
- 6.0 Revegetation using appropriate species associated stages, planted to represent a natural system.
- 7.0 Planting specifications based on stream morphology principles.






Width TBC Raised crossing Revegetation of Coastal Galley Rainforest











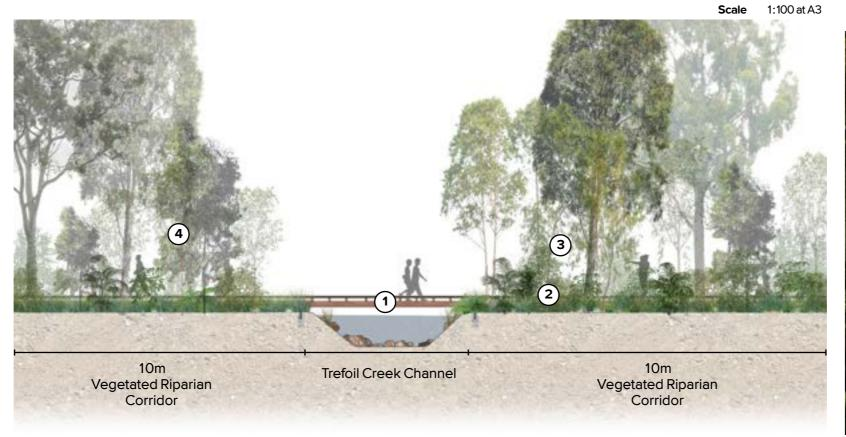
Scale 1:50 at A3

Water Interface Typology // Raised Path and Bridge

Legend

- Raised FRB Steel Bridge with kerb
- 2000mm wide raised Mesh pathprevention from further erosion

 - allow water runoff
- Revegetation of Coastal Gallery Rainforest 3
- Revegetation of Sandstone Gully Forest
- Creek line rehabilitation
 - Noxious weed control
 - Mitigate flood risks by stabilising









Scale

1:50 at A3



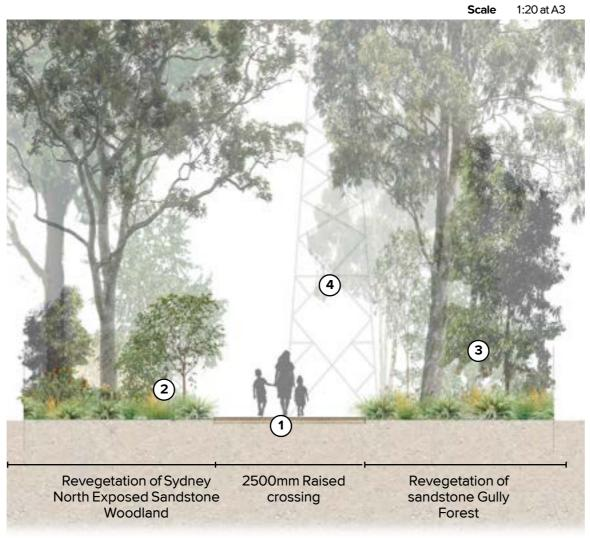
"All waterways are important – they mean life - they are the veins of the Mother." - Tracie Howie

Balarinji Report, 2021.

Maintenance Access Path // Reinforced Existing Conditions

Legend

- Existing 2500mm maintenance gravel access path
 soil rehabilitation
- Revegetation of Sydney North Exposed Sandstone Woodland
- Revegetation of Sandstone Gully Forest 3
- Existing Tower with 20m clearing to Ausgrid standards 4

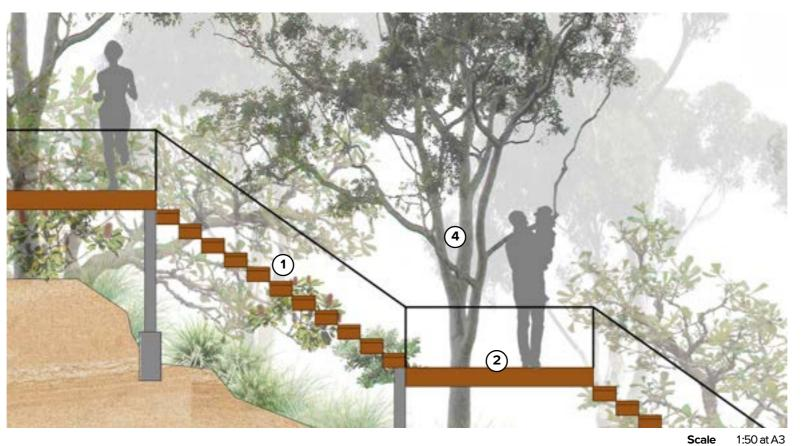





Frenchs Forest Access Path // Reinforced Existing Conditions

Legend

- 1 Stairs access off Frenchs Forest Road
- Viewing platforms and rest stops to Walking Track
- Re-vegetation of Sandstone Gully Forest
- Retention of mature trees with paths wrapping around existing vegetation where possible, subject to site visit









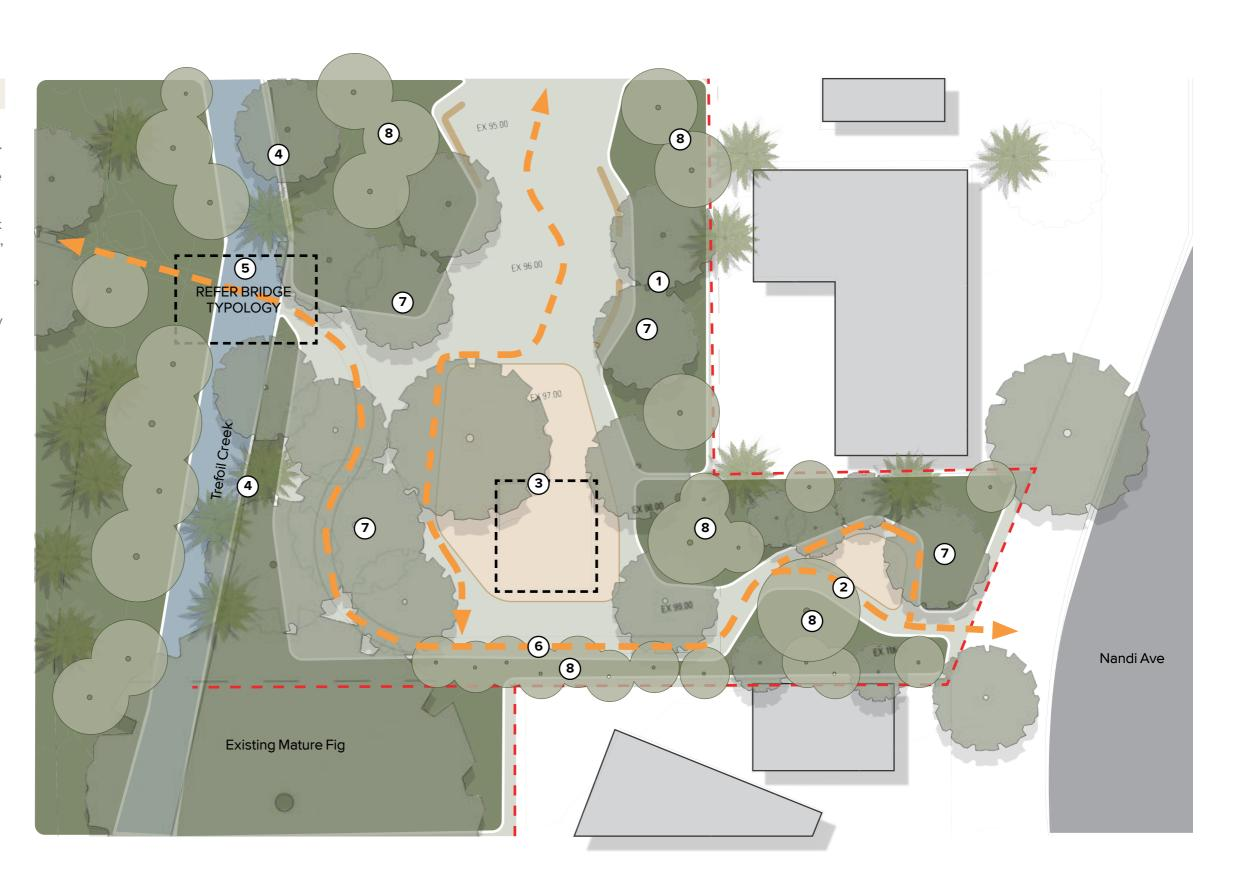


Playground Upgrade // Landscape Concept

Legend

- APZ vegetated conditions to residential edge to council standards.
- Opportunity to enhance and privatise entry, if required by DPIE.
- Opportunity to enhance existing park conditions with natural play elements, seating amenity, open lawn, Any CPTED lighting to be non invasive with minimal impacts to residents.
- Opportunity to re-vegetation ecology along water edge and activate community waterway legacy.
- Activate water crossing, refer Water interface typology.
- Opportunity to introduce formal pathways and ensure accessible access to play area and provide signage.
- Opportunity to retain and enhance existing vegetation community groups.
- Potential to reintroduce endangered trees

Works to provide improved amenity, safety and rehabiliation of ecology and creek.



Playground Opportunities // Landscape Concept

Legend

- Opportunities for nature play elements at key intersections of new walking trail. Located within opened space to reduce ground works and minimise impact to existing vegetations.
- (2) Proposed walking trail
- Opportunity to retain and enhance existing vegetation community groups.
- Potential to reintroduce endangered trees
- **5** Existing creek and new water crossing.

New playground space to provide improved amenity, safety and educational opportunities.



Playground Character // Landscape Concept

The Experience





AUDIENCE
/ Play seekers
/ Kids
/ Families
/ Birthday groups
/ Pedestrian
/ Bird watchers
/ Multigenerational
/ Universal use
/ Locals

See: Tall Eucalyptus trees, textured grasses and ferns, foliage, filtered views to French Forest hospital, children exploring, families, birds, Hear: birds singing, rustling leaves, water running, children playing, people talking Smell: Earth, plants, sunscreen, cut grass, wildflowers

The Character

Entry to pocket park can be found on foot via Nandi Avenue or a longer journey to play space from another vehicular arrival west of the site. At entry to the park endemic vegetation revitalise residential edges along a formalised accessible path. The park its self establishes a clear perimeter with meaningful sensory play elements through passive and imaginative play for all age groups and abilities levels.

The Coastal Sandstone Gully
Forest creating a green buffer
around the park, while retaining
site lines and universal access. A
trail continues north- east of the
site exploring different vegetation
communities and backing onto
private and screened residential
edges.





The Elements





PROGRAMME
/ Group table settings
/ Single and pram use seating
/ Formalised pathways
/ Natural play elements
/ Access to bridge over creek
/ Bush tucker gardens
/ Open turflawn
/ Indigenous trees and shrubs
/ Revegetation of creek edges
and reintroduction of endemic
species
/ Signage and sensory play

// Landscape Strategy

Movement & Way finding Strategy // Landscape Strategy

Wayfinding

"The most commonly nominated feature for the upgraded Nandi Reserve was the inclusion of a walking loop and/or bike path." Parks for People Phase 1 What we Heard Report, JOC Consulting for DPIE.

There is significant opporuntity to provide educational element within these movement loops. Proposed education through out the site can include:

- seed propergation and dispersal
- ecological signage
- demonstrational zones and signage of country conection

"As a space of such unique environmental importance, survey participants also nominated "Native flora and fauna education" as the number one theme or topic that they wished to see expressed in the design and space of the new park." Parks for People - Phase 1 What we Heard Report, JOC Consulting for DPIE.

Legend

Gallery Rainforest Walk

Native Short Loop

Sandstone Gully Loop with 2m wide path

Graded Stair Access

Maintenance Access path



Scale 1:4000 at A3 24

Pavement Strategy // Landscape Strategy

Legend

Gravel pathway (Refer Section PG)

Concrete formalised pathway (Refer Section PG)

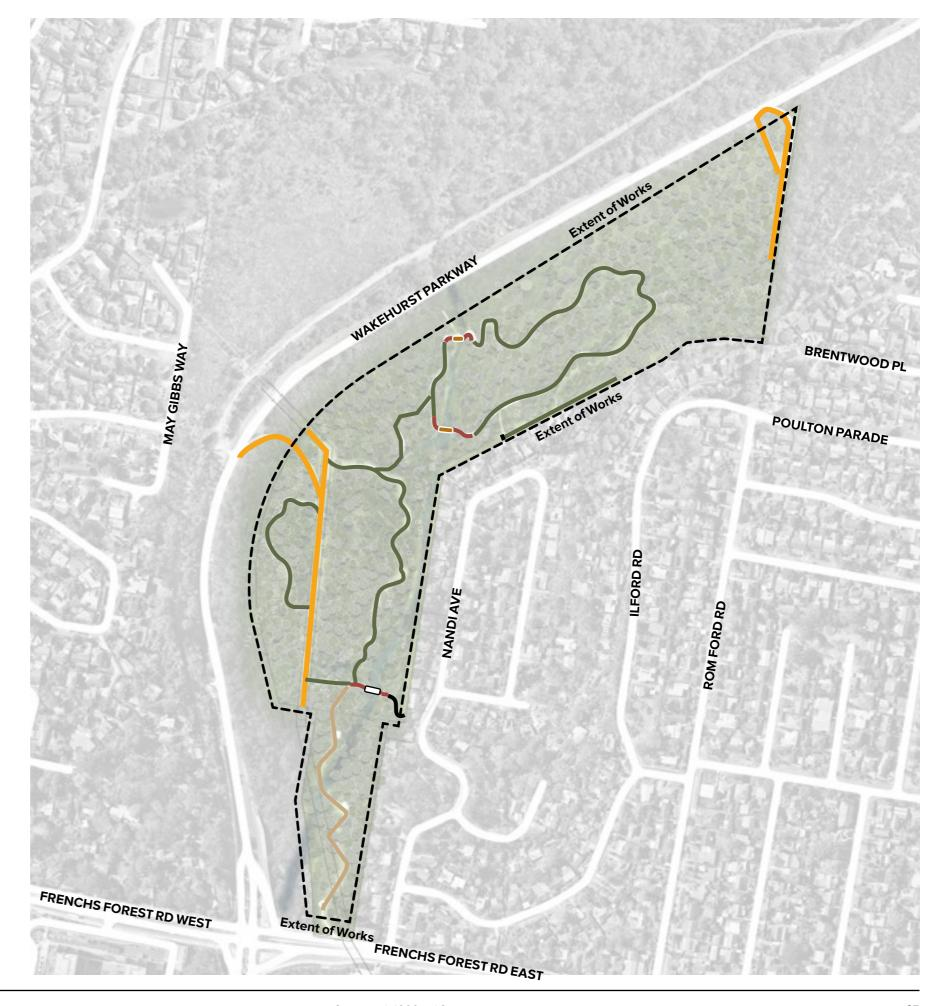
Raised Boardwalk (Refer Section PG)

Wide Easement access pathway (Refer Section PG)

Crossing Type 1- Rock Edge

Crossing Type 2

Graded Stair Access



Scale 1:4000 at A3 25

Tree Revegetation Strategy // Landscape Strategy









luehmanniana











Eucalyptus



















Banksia ericifolia







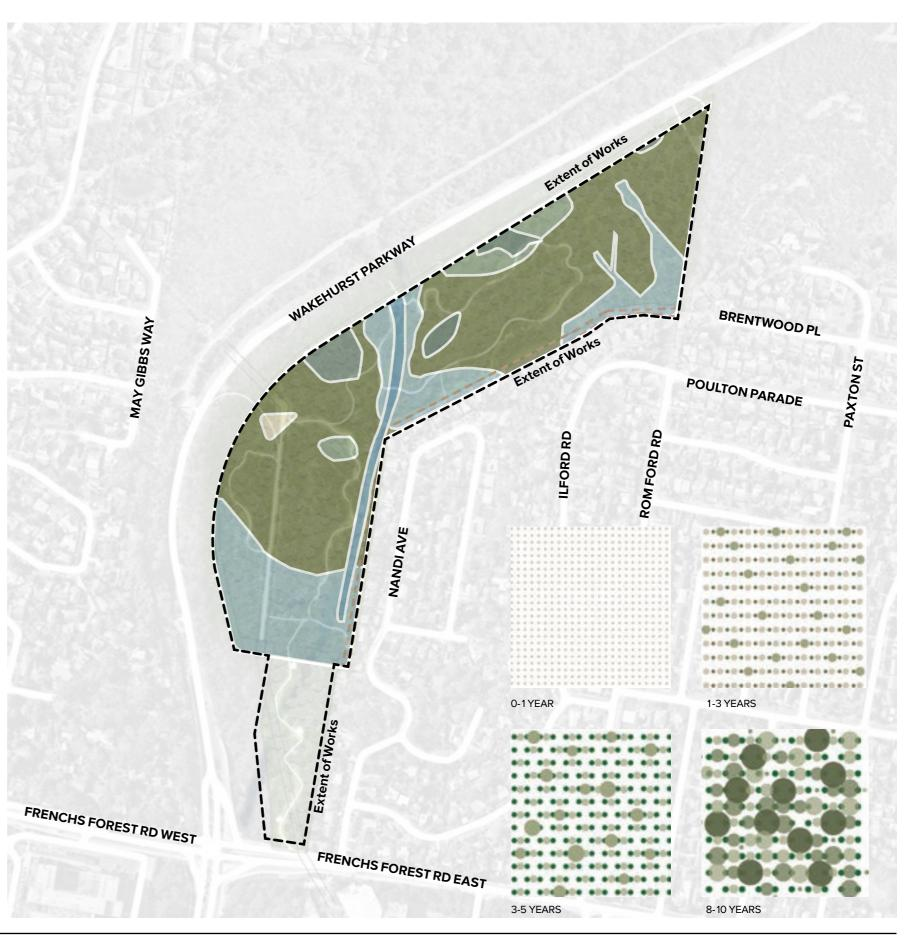
undulatum

gummiferum



"Stop and listen for the sound of the Cockatoos. That will tell you what time it is." - Adam Byrne

Balarinji Report, 2021.



Scale 1:4000 at A3 26



trinervium



















Rehabilitation works including:

- Protection and retention of significant clusters of threatened species
- Ensure on going and long term preservation and maintenance of tree assets using suitable species
- Removal of noxious weeds
- Retention of existing understorey native vegetation



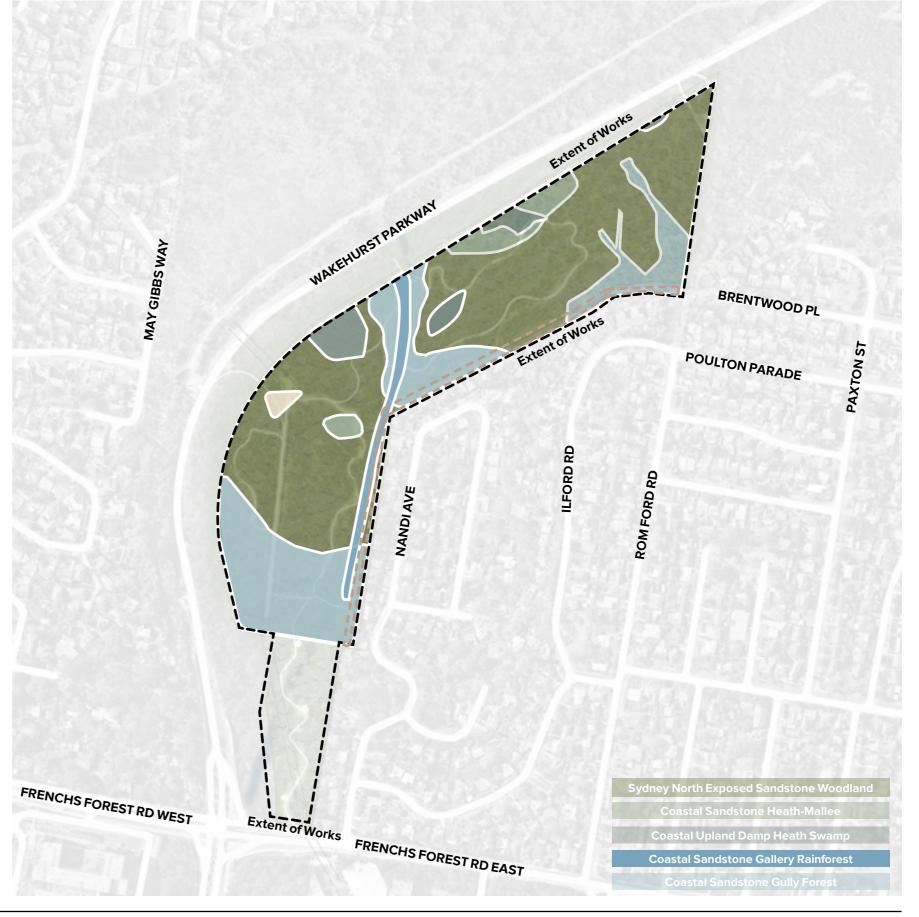


Coastal Sandstone Gallery Rainforest parramattensis undulatum linariifolia

Rehabilitation works including:

- Protection and management of riparian corridor habitat
- Harvest of seed banks for the purposes of on site regeneration of endemic vegetation community groups
- Mitigate flood risks by stabilising creek line
- Improve ecological resilience by revegetation native species





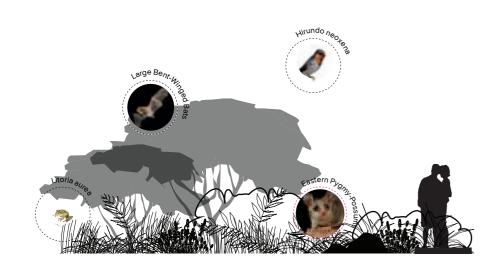
Coastal Upland Damp Heath Swamp polymorpha



— — — APZ conditions









Coastal Sandstone heath- mallee Leptospermum trinervium





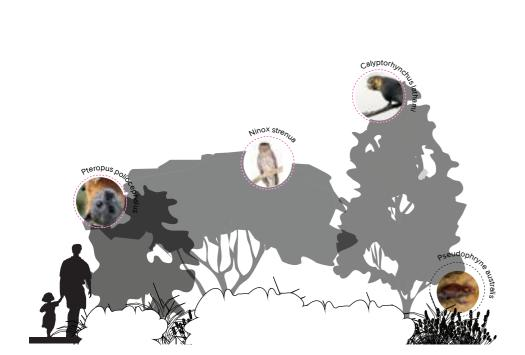






Actinotus minor

Leucopogon microphyllus





Scale 1:4000 at A3

Sydney North Exposed Sandstone Woodland

















Consulting for DPIE.





from the Social Pinpoint activity. Parks for People Phase 1 What we Heard Report, JOC





As an area of natural beauty, and "a known habitat for the Powerful Owl", the need to preserve the natural ecology of the reserve was the number one up-voted comment

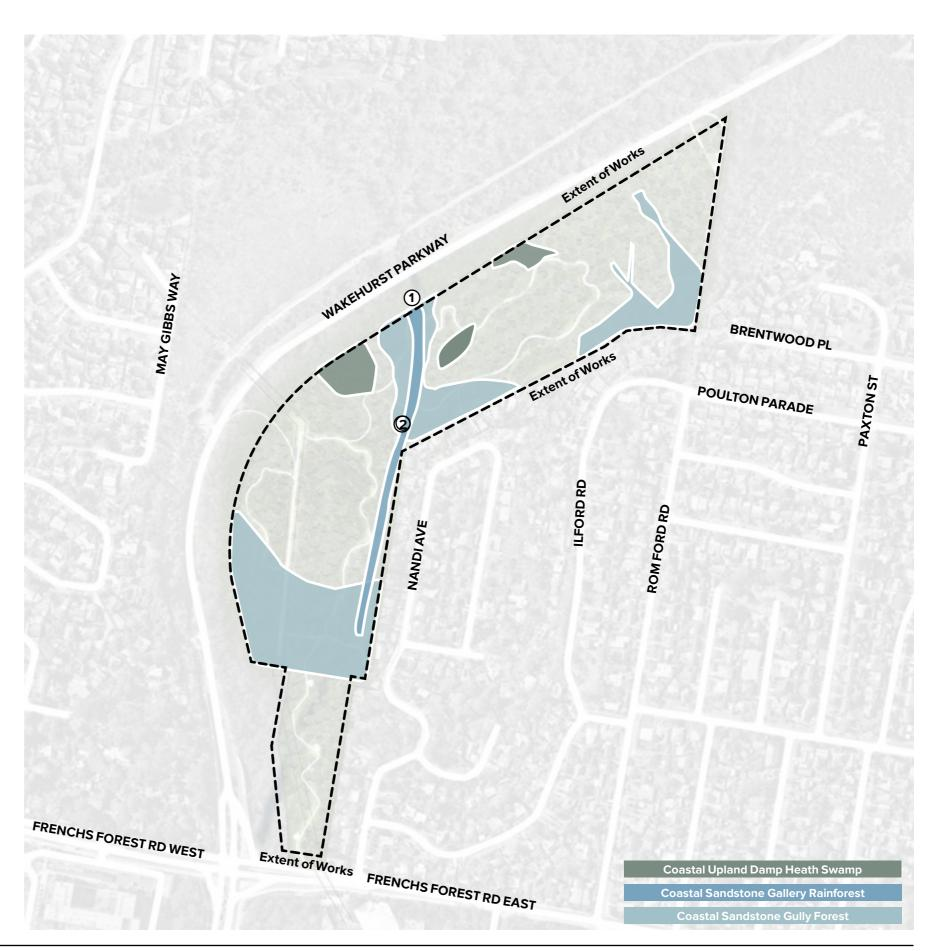




WSUD and Hydrology Strategy // Landscape Strategy

Civil Engineer

- The proposed works will maintain or divert the existing overland flow within the site.
- During the construction stage of the project, sediment and erosion control measures will be installed and maintained until construction is completed.
- The proposed sedimentation and erosion control measures will prevent sediment laden stormwater from flowing into adjoining properties, bushland, roadways or receiving water bodies.
- Stormwater controls on site will be detailed in an erosion and sediment control plan which will be in accordance with relevant regulatory authority guidelines including Landcom NSW's Managing Urban Stormwater, Soils and Construction ("Blue Book").
- Erosion and sediment control plans will be prepared for the site as part of the schematic design process.
- Existing Stormwater pipe network through site
- 2 Existing Channel and Creek



Scale 1:4000 at A3 32

ARCADIA