

Minto Precinct





To view an electronic version in PDF format, visit www.planning.nsw.gov.au

© Crown Copyright 2017

Department Planning and Environment

Printed 2017

Disclaimer

While every reasonable effort has been made to ensure that this document is correct at the time of printing, the State of New South Wales, its agents and employees, disclaim any and all liability to any person in respect of anything or the consequences of anything done or omitted to be done in reliance or upon the whole or any part of this document.

Copyright Notice

In keeping with the Planning and Environment's commitment to encourage the availability of information, you are welcome to reproduce the material that appears in this Planning Proposal for personal, in-house or non-commercial use without formal permission or charge. All other rights are reserved. If you wish to reproduce, alter, store or transmit material appearing in this Planning Report for any other purpose, a request for formal permission should be directed to:

Planning and Environment GPO Box 39 Sydney NSW 2001

You are required to acknowledge that the material is provided by the Department or the owner of the copyright as indicated in this Planning Report and to include this copyright notice and disclaimer in any copy. You are also required to acknowledge the author (the Department of Planning and Infrastructure) of the material as indicated in this Planning Proposal.



The purpose and background of the analysis		Transport and Movement
Precinct Character An overview of the precinct's character	05	Walking Catchment
		Open Space Network
Demographics and Economy A snapshot of the people, homes and jobs within the precinct	06	Topography
Site Context A summary of the precinct's environmental and built form constraints	07	Flooding and Drainage
Minto Vision	16	Vegetation and Ecology
The vision for the precinct informed by the above analysis		Bushfire Risk
Precinct Plan The framework to guide future growth in the precinct	18	Heritage
Projected Growth	22	Recent Residential Developmen
Short, medium and long term housing and employment projections		Land Ownership
Infrastructure Analysis Summary of the infrastructure items required to support the projected growth	23	Social Infrastructure
ort Structure		Minto Pi

Ο



Introduction

Purpose of the Land Use and Infrastructure Analysis

This Analysis forms part of the Glenfield to Macarthur Land Use and Infrastructure Implementation Plan and describes the methodology and evidence base that informed the vision and projected growth for the Minto precinct. Applying the principles of ecologically sustainable development has been intrinsic to this process.

The Analysis has incorporated a review of the character, demographics and economy of Minto.

A comprehensive audit of the precinct's environmental and built form characteristics identified areas to be protected and unconstrained land suitable for development.

The vision and growth projections for the precinct have been informed by economic feasibility and market demand analysis and reflect the long term housing and employment needs for the area.

Recommended improvements to the transport network aim to encourage more people to walk, cycle and use public transport for local and regional trips.

Improved connections to ecological corridors and open spaces have been identified and recommendations made to improve the quality of open spaces and the public domain.

A summary of the infrastructure requirements to support the precinct's growth is also provided to guide more detailed service and infrastructure delivery investigations.

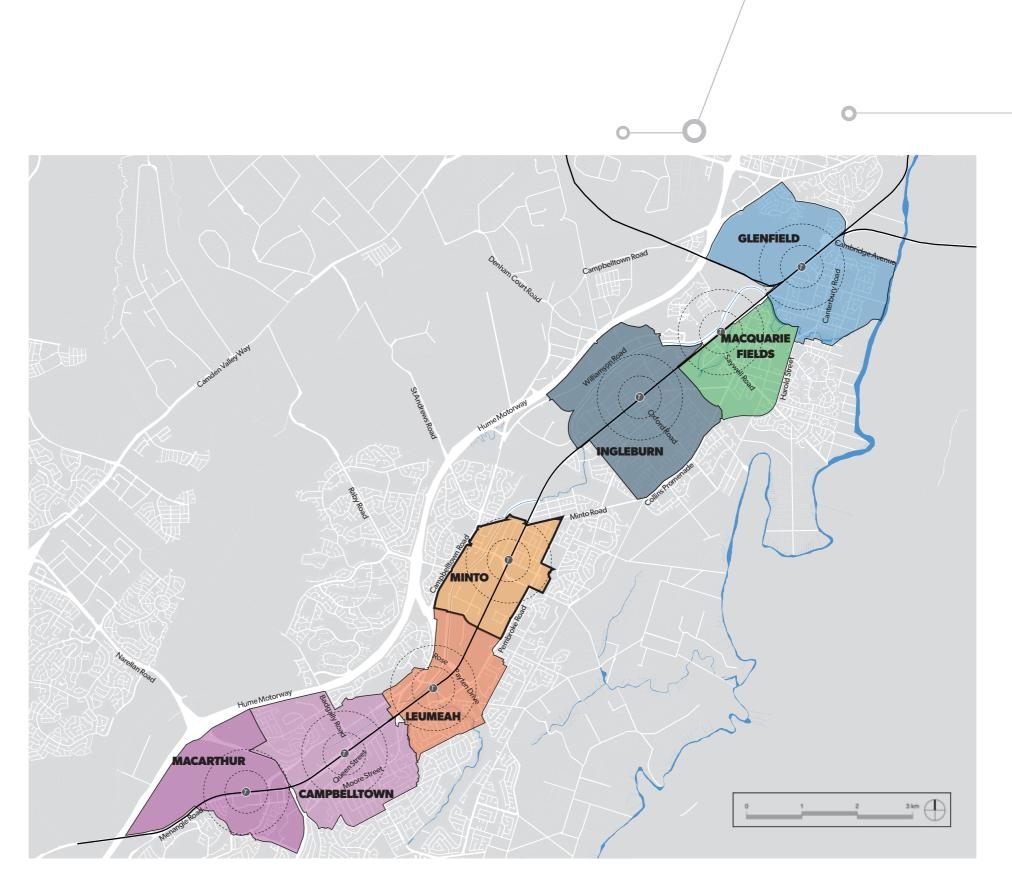


Figure 2: Glenfield to Macarthur Urban Renewal Corridor

Precinct Character

The Minto precinct is defined by Campbelltown Road in the west, Essex Road and Minto Road in the north, Pembroke Park in the south and Minto Marketplace in the east.

The boundary of the precinct is based on a radius of 800m-1.5km from Minto Station, which represents a 10-20 minute walking trip.

Minto precinct is located approximately 37 kilometres from Sydney. The precinct is located in the centre of the Glenfield to Macarthur urban renewal corridor, between Ingleburn and Leumeah stations on the Cumberland, Airport, Inner West and South Lines.

Minto is a predominantly industrial precinct, with large areas of light and heavy industrial uses on the western side of the rail corridor. On the eastern side of the precinct, land uses are divided by Ben Lomond Road with low rise residential and retail uses to the north and significant industrial uses to the south.

The Macarthur Intermodal Shipping Terminal is located on the eastern side of the precinct, south of Ben Lomond Road. The terminal is located on the Southern Sydney Freight Line.

Residential development is characterised by low rise detached housing. A small neighbourhood shopping centre is located adjacent to the station; however, the recently refurbished Minto Marketplace, approximately 1.5km east of the station, is the primary focus of retail activity in the precinct.

The precinct also contains a number of significant sporting fields and associated facilities directly across from the station, including Coronation Park and Minto Indoor Sports Centre.

An aerial image of the precinct is provided in Figure 3. A series of photos that illustrate the existing built form and character of the precinct are provided on page 7.





Figure 3: Minto precinct, with key landmarks identified



Minto Precinct

Demographics and Economy

Demographics

The population of the precinct is relatively small. At June 2016, there were 671 dwellings in the precinct, with an estimated population of 1879 people. Key characteristics of the precinct population from the census in 2011, include:

- > A larger proportion of children aged under 15 years, and fewer people in their twenties compared to Sydney as a whole
- > A larger proportion of people aged over 65 years compared to Campbelltown and Sydney, including a greater share of people aged over 85 years, a reflection of the location of an aged care facility within the precinct
- > A median age slightly below that of the Corridor and Sydney but slightly above that of Campbelltown LGA
- > A higher proportion of separate houses than Sydney, but smaller than Campbelltown LGA
- > A greater proportion of semi-detached terrace or townhouse dwellings than Campbelltown LGA and Sydney
- > A slightly smaller proportion of dwellings were owned outright or with a mortgage than Campbelltown LGA and Sydney

- A slightly lower proportion of families consisting of parents with children than Campbelltown LGA
- ▶ A lower proportion of couple only households than Campbelltown LGA and Sydney
- > A higher proportion of multiple family and other households compared to both Campbelltown LGA and Sydney
- > Average household size of the precinct was 2.8 persons per household which is slightly lower than the average of Campbelltown LGA but above that of the corridor
- > A higher proportion of people travelled to work by train than Campbelltown LGA and Sydney. Just over half of residents travelled to work by car, significantly less than Campbelltown LGA and Sydney.
- > A significantly higher proportion residents born overseas than Campbelltown LGA and Sydney. The top three countries of birth other than Australia are Bangladesh, India and Philippines.

Economy

In 2011, there were 3,477 jobs in the precinct. As the precinct is predominantly industrial, the majority of jobs were industrial, with a focus on heavy manufacturing. Minto Marketplace also provides a number of retail and business jobs in the precinct.

> 2.83 AVERAGE HOUSEHOLD SIZE




Figure 4: Key demographic facts for the Minto precinct



Figure 5: Key demographic facts for the Minto precinct

Constraints Analysis

This section is an assessment of the constraints within the precinct. The physical characteristics of the precinct have been mapped and analysed to identify constrained and unconstrained sites for renewal. These characteristics include: transport and movement; open space; topography; flooding; vegetation; bushfire risk; heritage; recent residential development; land ownership; and social infrastructure.

The combination of these elements reveal the overall level of development constraint within the precinct. However, not all constraints that are identified are necessarily barriers to change, often they are opportunities for renewal in the future.





Figure 6: Images demonstrating the existing character and built form of the Minto precinct



















Minto Precinct



Transport and Movement

Campbelltown Road and Pembroke Road serve as the primary north-south access ways in the precinct, while the Hume Motorway provides the main regional route for through traffic in the area. The main access points include Ben Lomond Road and Redfern Road which both run eastwest through the precinct.

East-west vehicle movements are limited, by the lack of road connections across the precinct due to the barrier formed by the rail line and the large industrial landholdings on the western side of the rail line. Ben Lomond provides the primary access across the rail line.



Walking Catchment

Figure 8 below demonstrates the 5, 10 and 20 minute walking catchments from Minto station. Pedestrian and cycling accessibility across the rail corridor is greatly restricted by the rail corridor and the lack of dedicated and signalised crossings along Minto and Redfern Roads, as well as Ben Lomond Road particularly near the school and public open spaces.

There are also a number of local streets with limited street lighting and pedestrian footpaths that further restrict active modes of transport.



Figure 7: Transport and movement within the Minto precinct

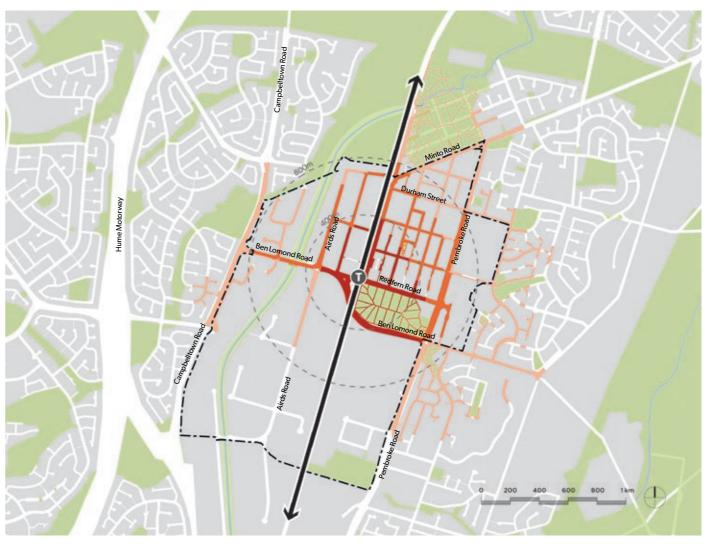


Figure 8: 5, 10 and 20 minute walking catchment within the Minto precinct





Open space network

Coronation Park provides significant recreational open space in the precinct. It is of regional significance, providing a number of community and sporting facilities which include an indoor leisure centre, 46 netball courts and associated building which host the NSW State Age Netball Championships, and a multipurpose oval.

South of Ben Lomond Road, public open space is limited to Pembroke Park. There are limited passive recreational opportunities in the precinct.

Bow Bowing Canal, located to the west of the railway line, flows north-south through the industrial area. This space is severely underutilised due to the lack of access, lighting and the built form character of the industrial land uses surrounding it.

Figure 9(b) identifies the location of recreational and passive open space in the precinct.







Figure 9(a): Coronation Park in Minto precinct

Figure 9(b): Open space network in the Minto precinct





Topography

The topography within the precinct is relatively flat. The industrial area in the west of the precinct is flat until a sharp ridgeline cuts into the south-western corner of the precinct along Campbelltown Road. This ridge-line gives some of the industrial estates views down into Minto.

The eastern half of the precinct gently rises upwards to the ridgeline at Minto Heights. The residential area to the north of the precinct is flat and slopes gently down to the rail corridor and Bow Bowing Canal.

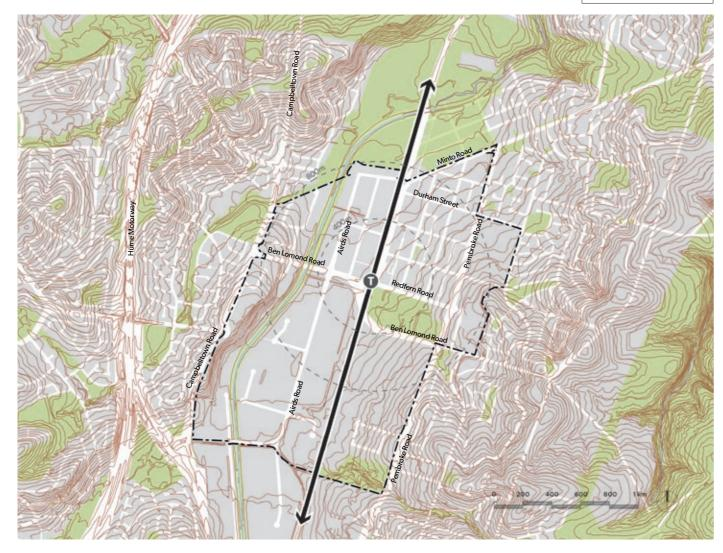
Flooding and Drainage

Figure 11 shows the location of waterways and associated riparian corridors in the precinct.

 \cap

Campbelltown City Council is currently preparing a Floodplain Management Plan to idenifty areas subject to flooding. Once finalised, this Plan will be used to manage flood risk and inform future planning for the precinct.

Any development of land within the precinct will need to consider whether the land is flood prone and address any relevant flooding controls.



Legend

Station

Frain Line

Precinct Boundary

2m Contour

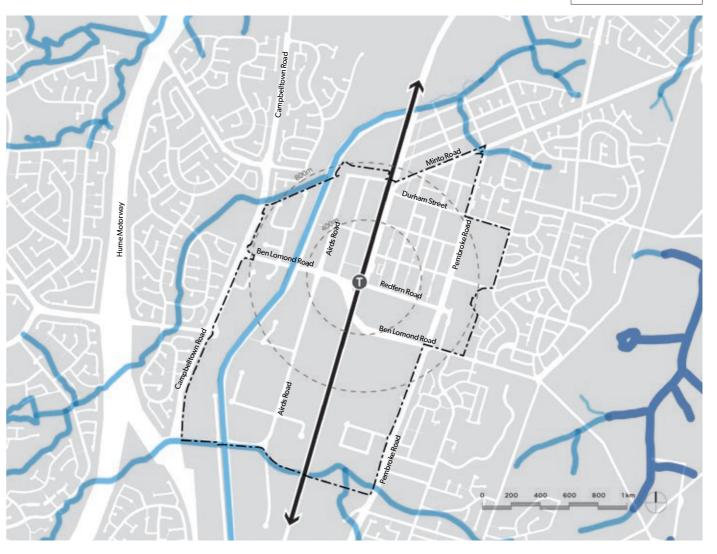


Figure 11: Riparian corridors and waterways within the Minto precinct



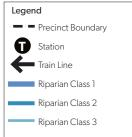


Figure 10: Topography within the Minto precinct

Vegetation and Ecology

The precinct contains very little vegetation that is classified as Endangered Ecological Communities under the *Threatened Species Conservation Act 1995*. In the south of the precinct, Pembroke Park contains small areas of Cumberland Plain Woodland and River Flat Eucalypt Forest on Coastal Floodplains.

Other smaller tracts include vegetation on the corner of Ben Lomond Drive and Pembroke Road, framing a newly developed industrial site.

Legend Precinct Boundary Station Train Line Riparian Class 1 Riparian Class 2 Riparian Class 3 Cumberland Plain Woodland River Flat Eucalypt Forest



Figure 12: Vegetation and ecology within the Minto precinct

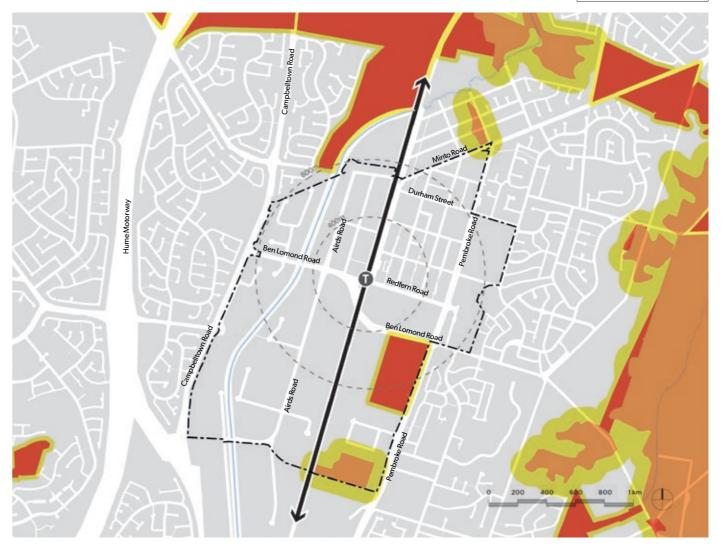



Figure 13: Areas of bushfire risk within the Minto precinct

Bushfire Risk

Due to the limited amount of vegetation in the precinct there is a relatively low amount of land that is subject to bushfire risk. The areas of risk are currently Pembroke Park which is unlikely to change use and newly developed industrial land to the south of Ben Lomond Road.

Any redevelopment of land within these bushfire prone areas will need to provide the required asset protection zones in accordance with relevant bushfire protection guidelines.





Minto Precinct



Heritage

There are no heritage items located in the precinct.

Located on the eastern boundary is Campbellfield (Redfern's Cottage), a local heritage item. Although not located within the precinct, any future development in the vicinity would need to consider this item.





Figure 14: Heritage items within the Minto precinct

Recent Residential Development

Analysis of recent residential development over the last 15 years indicated that incremental low rise development has occurred throughout the precinct. Figure 15 below illustrates where this development has occurred.

Much of the recent development has occurred outside of the precinct to the east at Minto Heights (One Minto), with some dispersed recent development occurring within the precinct.

A relatively low proportion of existing dwellings in Minto have been redeveloped. This provides opportunities for a large number of sites in the precinct to be redeveloped over the next 20 years due to the condition and age of the existing building stock.

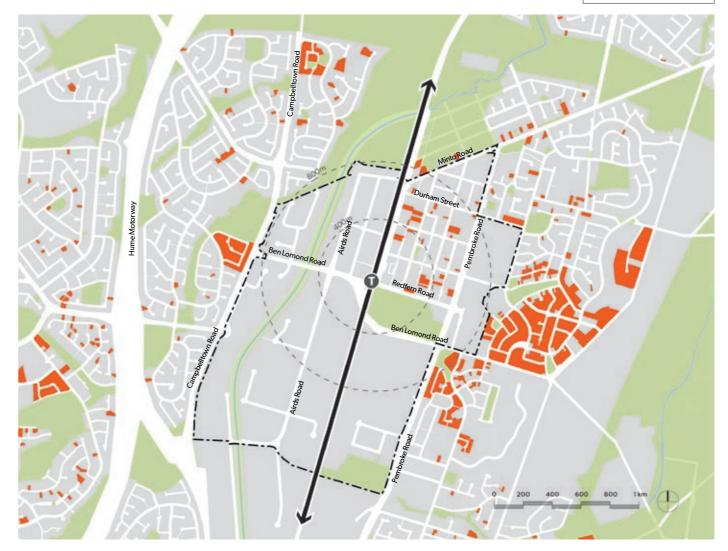


Figure 15: Recent residential development within the Minto precinct



Land Ownership

The following figure illustrates the different land ownership patterns in the precinct. The NSW Government has a small number of landholdings including Minto Public School, Sarah Redfern High School and the Minto Leisure Centre.

A number of land holdings are owned by Campbelltown City Council, including the Bow Bowing Creek and Canal, Coronation Park, Pembroke Park and the Indoor Sports Centre.

There is some residential strata titled land in the eastern corner of the precinct, and a small amount of industrial/commercial strata in the west of the precinct.

Overhead transmission wires and corresponding easements traverse the length of the precinct from the north to the south along the train line. This significant utility service and easement corridor represent a constraint to certain types of land within its vicinity.



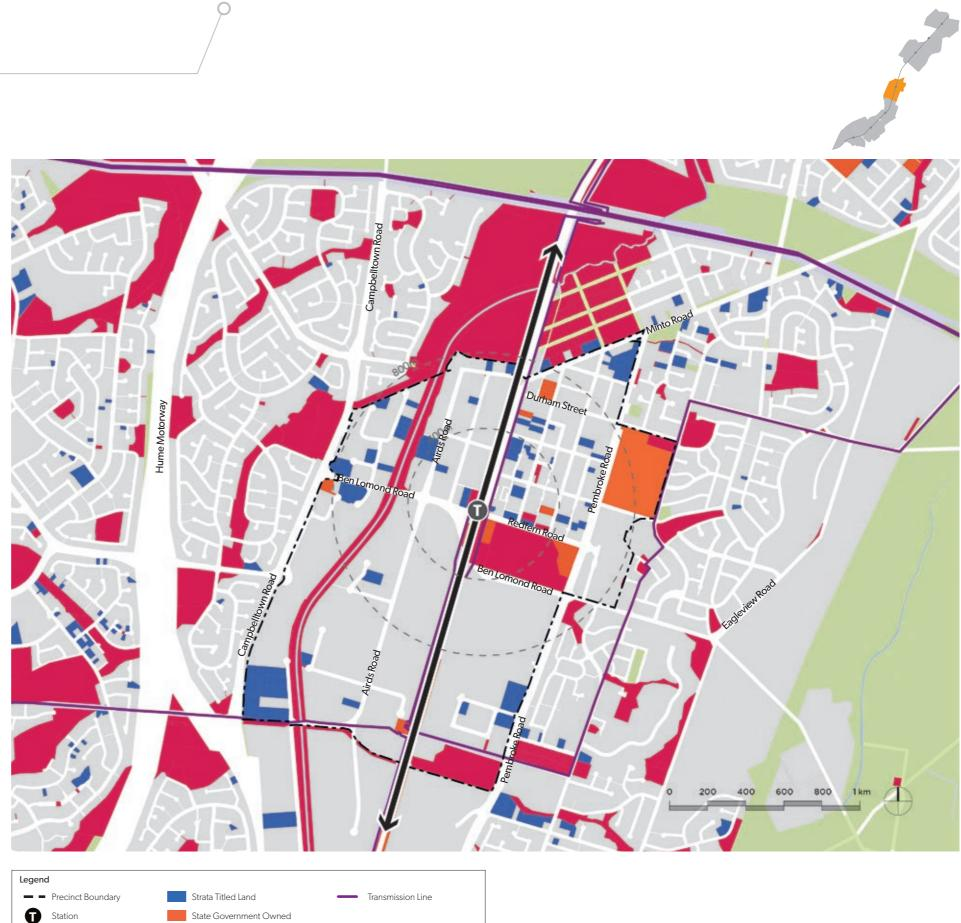


Figure 16: Land ownership within the Minto precinct

Local Government Owned

Frain Line





Social Infrastructure

The precinct is well served by community facilities and infrastructure, as indicated in Figure 17. There are two open spaces, two schools, as well as a range of religious centres, childcare and early learning facilities, and community services.

Many of the community facilities are located in the eastern half of the precinct within an 800m radius of the station. The majority of the precinct's residents live in this eastern half of the precinct.

Local Government Social Infrastructure

1. Coronation Park

- 2. Minto Community Hall
- 3. Minto Early Learning Centre
- 4. Minto Scouts and Guides
- 5. Pembroke Park

State Government Social Infrastructure

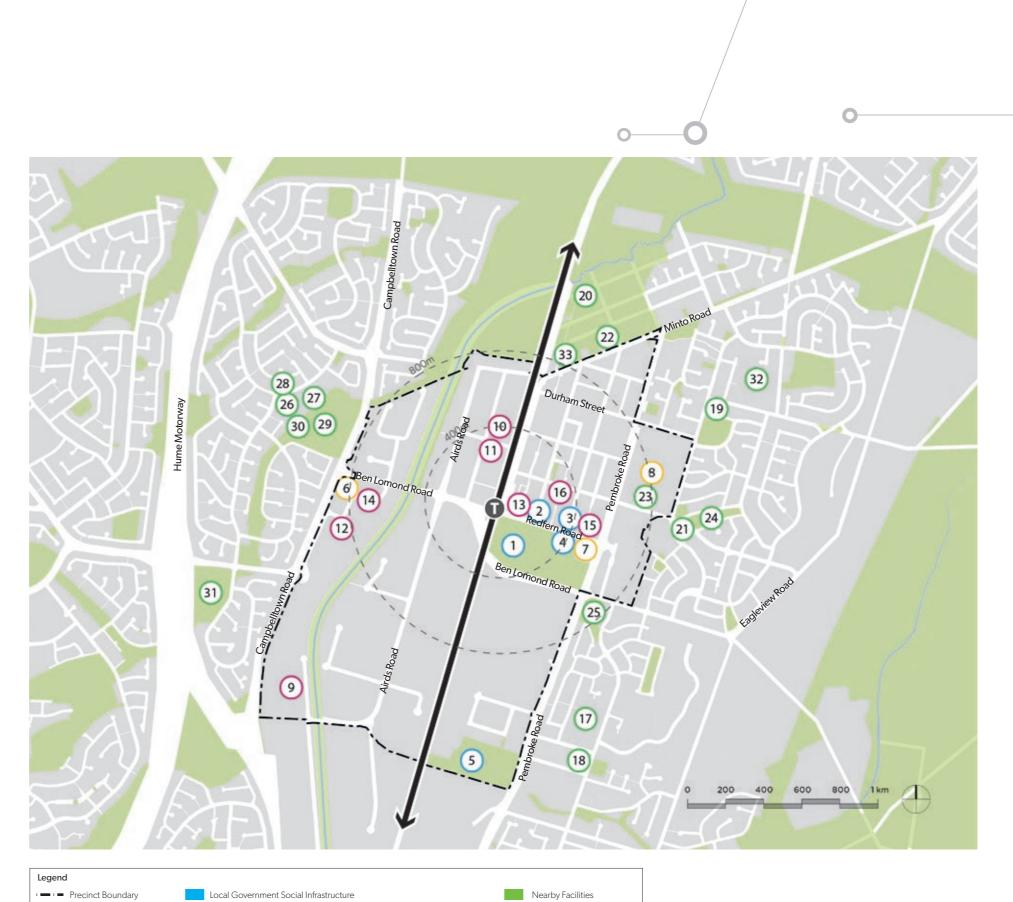
- 6. Minto Fire Station
- 7. Minto Public School
- 8. Sarah Redfern Public School and Playing Fields

Private and Non-government Infrastructure

- 9. Assemblies of God Church
- 10. Faith Tabernacle
- 11. Empowered Church
- 12. Fastlane Karting
- 13. Minto Medical Centre
- 14. New Generation Child Care
- 15. St James Anglican Church
- 16. The Rainbow Family Centres for Children

Nearby facilities servicing the precinct

- 17. Campbellfield Public School (primary)
- 18. Emergency Services Operations Centre (RFS & SFS)
- 19. Kabbarli Child Care
- 20. Kayess Park Touch Football Complex
- 21. Minto One Community Centre
- 22. Minto PCYC
- 23. Passfield Park Public School (primary, special needs)
- 24. Redfern Park
- 25. Rose Park
- 26. St Andrews Child Care
- 27. St Andrews Medical Centre
- 28. St Andrews Neighbourhood Centre
- 29. St Andrews Park
- 30. St Andrews Public School (primary)
- 31. Stromeferry Reserve
- 32. The Grange Public School, Minto (primary)
- 33. Victoria Park Hockey fields (Minto Showgrounds)





State Government Social Infrastructure

Private and Non-Government Sector Social Infrastructure

Ø

Station

Train Line

Combined Constraints

The combined constraints mapping indicates that there are large areas of the precinct that are unconstrained.

Very few lots in the western half of the precinct are constrained, with strata being the only prohibitive constraint.

The land to the east of the station has seen a small amount of recent residential development over the last 5-10 years and is likely to accommodate renewal over the term of this strategy.

Unconstrained Land

Unconstrained land provides the most potential for renewal over the next 20 years, subject to further investigations.

The eastern half of the precinct is relatively unconstrained and has potential to contribute to the future renewal and capacity of the precinct.

There are also large areas of unconstrained land on the western side of the rail corridor which have the potential to contribute to the renewal of industrial and employment uses in the future.

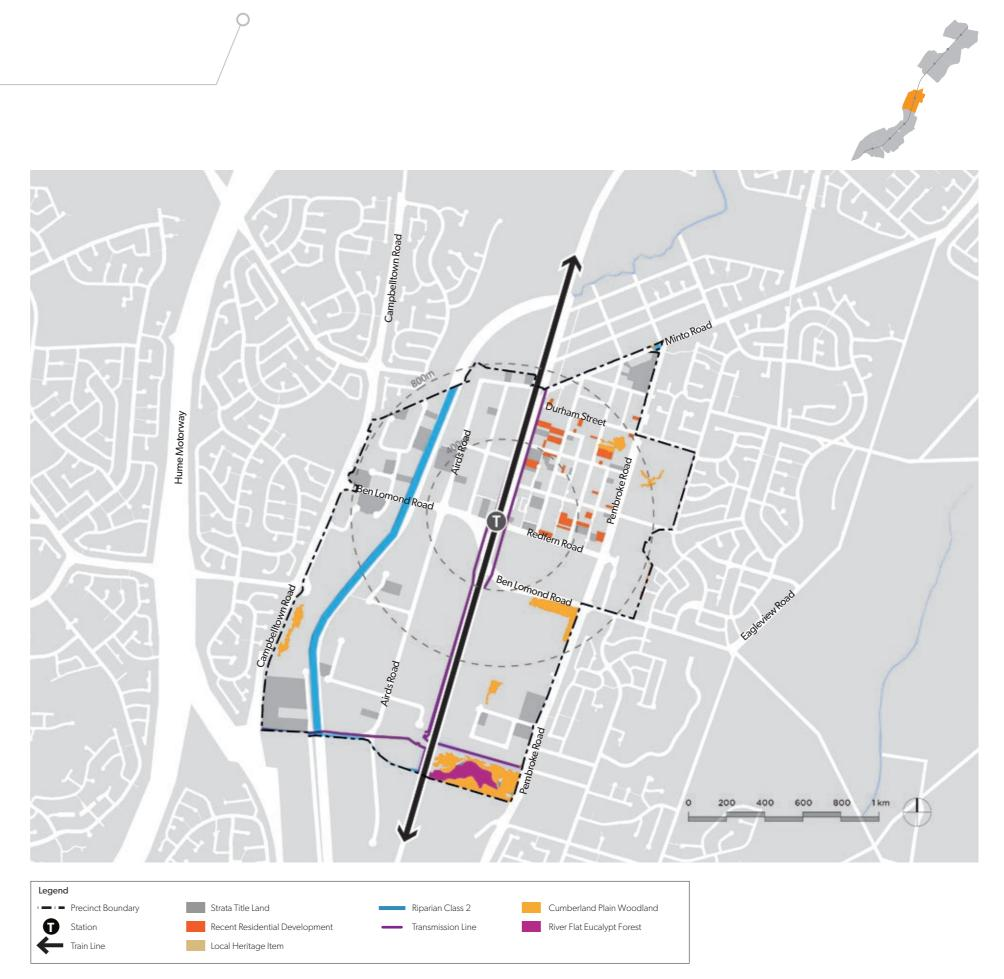


Figure 18: Combined constraints within the Minto precinct







Housing

- Provide a variety of housing types within walking distance of the station to cater for all members of the community.
- Retain the existing character of areas north of Durham Street, while encouraging medium rise apartments west of Pembroke Road.

Jobs

- An upgraded local centre will complement Minto Marketplace by creating a lively and active hub around the station that services the daily shopping needs of residents and commuters.
- Construction and industrial related jobs will continue to be the major land use for the precinct as the demand for new housing increases.
- Longer term potential for the precinct's employment lands to accommodate industrial related office uses and more consolidated employment activities.



Movement Network

- and lighting.
- adjacent to the rail corridor.
- northern ecological corridor.
- tree planting.

Open Space and Public Domain

- open spaces.

Built Form

- increase trade for local businesses.

• Promote cycling and walking by providing new shared pathways, separated cycleways, footpaths, pedestrian refuges, street tree planting, bicycle storage facilities

• Develop a continuous, safe regional commuter and recreational cycle route from Glenfield to Macarthur

• Introduce new local cycle routes to improve connections with Minto station and the surrounding area, including through the

• Improve connections between Minto Marketplace and Minto station through the transformation of Redfern Road as a major transport route with widened footpaths, cycle paths and street

• Enhance the local centre around Minto station with pedestrian friendly streets, outdoor dining, street tree planting, inviting public gathering spaces and attractive street furniture.

• Establish a quality open space and public domain network that provides better linkages to and upgrades of existing

• Enhance the importance of Coronation Park as a district asset through a diversification of uses, upgraded change rooms and a district size children's playground.

• Ground floor retail and local jobs within the local centre around Minto station to generate activity.

• Providing a range of building heights, with increased heights closest to the station to maximise pedestrian activity and





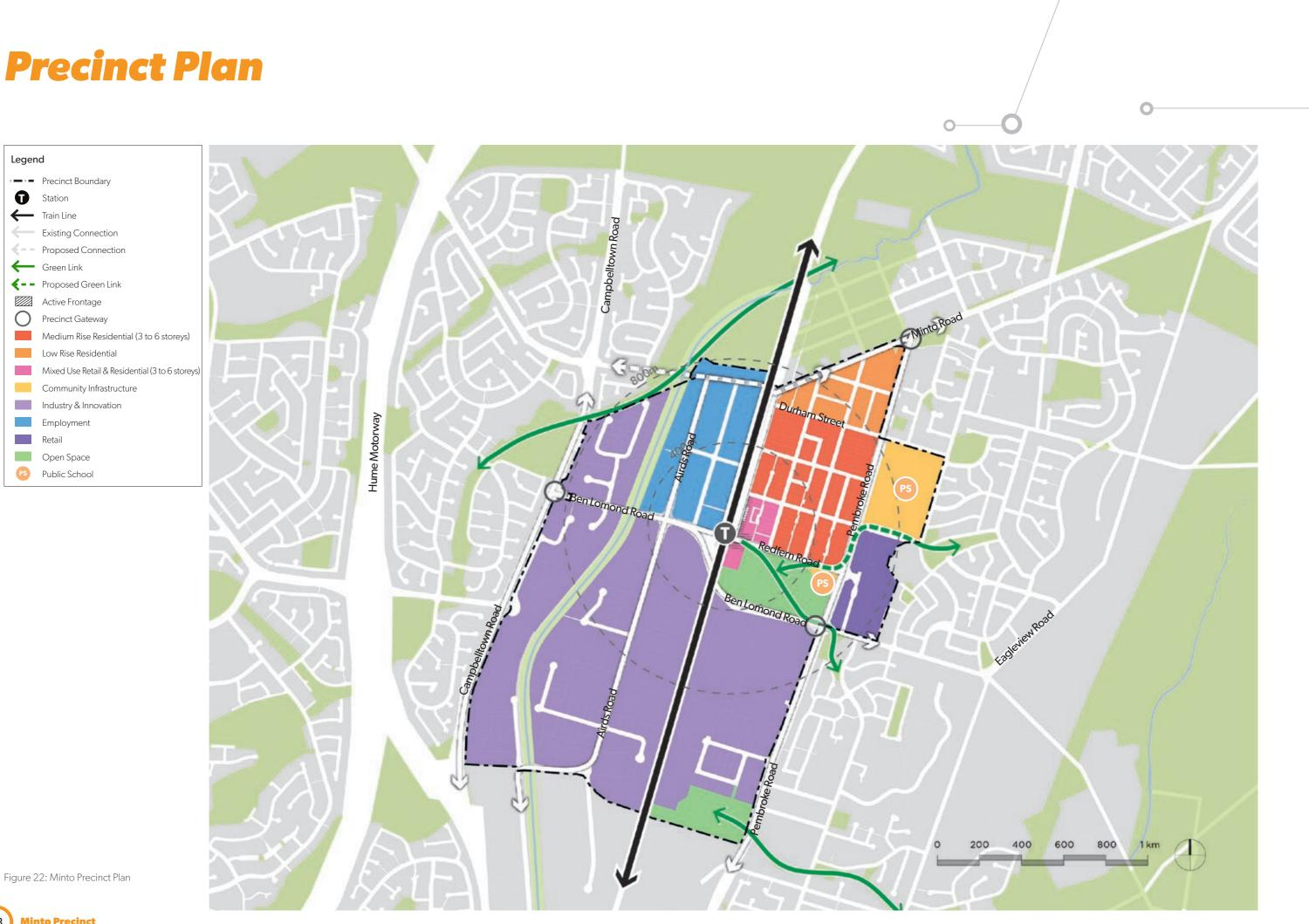


"An important employment centre that also meets the community's retail needs"

Figure 21: Desired future character for the Minto precinct, Redfern Road



OPrecinct Plan



Future Precinct Character

The following diagrams and images demonstrate the desired future character for each area in Minto precinct.

Low Rise Residential

This area will evolve to become a mixture of singledetached dwellings and town-houses, which will serve as a transition between the existing low rise residential areas beyond the precinct and medium rise housing closer to the station.


Medium Rise Residential

This area could accommodate town houses and medium rise apartments where the site is an appropriate size to deliver a high level of amenity. This could comprise of 3-6 storey apartment buildings, with potential for landscaped setbacks to enhance the existing streetscape.

Mixed Use Retail & Residential

This area could accommodate a mix of retail and residential uses that would complement the character of the local area. Buildings would have ground floor retail that would provide local services for residents and commuters, with apartments above ranging from 3-6 storeys in height. These would be set back from the street to ensure the scale and feel of Minto Road is maintained.

These areas could accommodate large floorplate industrial and commercial offices and workshops on sites that are carefully designed to integrate with existing uses. These areas will experience intensification of employment over time. Offices and more consolidated employment activities are likely to occur, particularly close to the station in the north west.





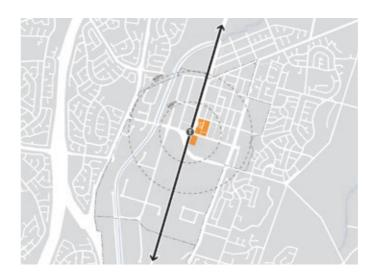




Figure 23: Proposed location of low rise residential, and desired character and built form



Figure 24: Proposed location of medium rise residential, and desired character and built form



Figure 25: Proposed location of mixed use retail & residential, and desired character and built form



Industry & Innovation and Employment





Figure 26: Proposed location of industry & innovation and employment, and desired character and built form

Minto Precinct

OPrecinct Plan

Transport and Movement

The proposed transport network aims to:

- Improve walking and cycling connections to Minto Station;
- Increase direct bus routes and improve suburban bus route travel times to centres; and
- Improve road and street legibility and permeability throughout the precinct.

Key network improvements are identified in Figure 27 and include:

Public Transport

- Investigate opportunities to improve direct connections and reduce travel times for the suburban bus network to create a more connected system that provides direct routes to, from and through the corridor
- Consideration of a local loop bus service within the precinct
- ▶ Kiss and ride facility on the eastern side of Minto Station

Walking and Cycling

- New regional cycle route parallel to the railway line to provide better connections to the station and surrounding area
- Series of local cycle network improvements, including;
 - Surrey Street
 - Stafford Street/Monaghan Street
 - Through Coronation Park to Rose Reserve
- Streetscape works, such as footpath improvements and pedestrian crossings, to improve station connections and pedestrian environments particularly in the employment areas west of the station.

Parking

Undertake a parking study for the precinct to identify parking demand, develop appropriate parking management strategies and identify opporuntities for improved mode share to increase walking, cycling and public transport use.



Figure 27: Proposed transport infrastructure improvements in Minto

Environment and Open Space

Coronation Park provides significant recreation and sporting facilities for the precinct and wider district. Due to the heavy utilisation of Coronation Park by organised sporting activities, there are limited opportunities for passive recreation within the precinct.

Priorities for the precinct include investigating opportunities to improve passive recreation, improving green links and upgrading existing recreation facilities and amenities.

Key recommendations for the precinct are proposed to:

- Enhance Coronation Park as a district recreation facility with diversified uses, including children's play equipment
- Enhance Pembroke Park as a significant ecological asset
- > Encourage green streets linking green spaces within the precinct
- Enhance and improve connectivity to ecological corridors and green links
- Improve regional and local cycle and walking connections within the precinct
- Supplement existing street tree plantings.

Community Facilities

The precinct is well served by the Minto Community Hall. The modest forecast population growth for the precinct will not generate a need for any additional community facilities.

Education

The precinct is already well served with two public schools. The Department of Education will monitor student numbers to ensure that existing school facilities can be updated and upgraded to respond to any increase in demand. Advice from the NSW Department of Education indicates that any additional demand for schools is likely to be met through expansion of existing schools and no new schools are likely to be required by 2036. As precinct planning occurs, the Department will work with Campbelltown Council and the Department of Planning and Environment to identify a suitable school site.



Figure 28: Proposed social infrastructure improvements in Minto



Projected Growth

Projected Growth

Minto precinct's projected growth is a calculation of the amount of residential and employment development that is expected to take place by 2036. The outcome of these projected growth calculations is provided below.

Residential

The Department applied the Urban Feasibility Model (UFM) to determine the precinct's development potential under existing market conditions. The analysis indicated the potential for low rise developments to be feasibly developed in the current market.

Additional market demand analysis indicated that in the short to medium term, feasibility may increase as land values and property prices increase and the availability of detached homes decreases. It is anticipated that around 350 additional dwellings could be delivered in the precinct by 2036. This equates to around 18 dwellings per year, which has been used to assess future infrastructure requirements in the precinct.

Low rise residential housing will continue to be the predominant housing type to be developed throughout the precinct in the short term. However, over time there is likely to be increasing demand for a greater diversity of housing close to the station, which will facilitate more retail investment and employment opportunities. This is consistent with broader market trends. Further from the station, low rise housing will remain the predominant housing type.

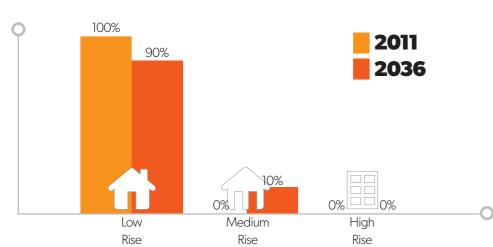


Figure 29: Existing and projected dwelling growth by typology in Minto

Dwelling Type	2021	2031	2036
Low Rise	100	150	250
Medium Rise	0	50	100
High Rise	0	0	0
Total Dwellings	100	200	350

Figure 30: Cumulative projected dwelling growth in Minto

Employment

An employment lands analysis projected demand for an additional 100,000m² of employment lands within the precinct to 2036. This will deliver around 1,800 additional jobs, predominately in education and health (46,000m²) and industry $(39,000m^2)$.

The Precinct Plan provides appropriate employment floorspace to ensure there is capacity to accommodate this employment growth.

The majority of industrial land will be retained on the western side of the precinct to provide for the additional industrial floorspace requirements. Redevelopment of the local centre adjacent to the station will provide the required additional capacity for retail floorspace.

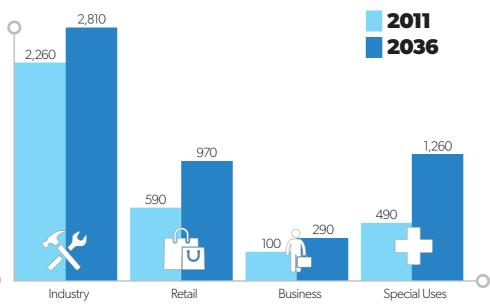


Figure 31: Existing and projected jobs growth by typology in Minto

Job Type	2021	2031	2036
Industry	250	490	550
Retail	220	320	380
Business	70	80	90
Special Uses	320	620	770
Total Jobs	860	1,510	1,790

Figure 32: Cumulative projected jobs growth in Minto

Calculating Growth Potential

Minto precinct's projected growth is a calculation of the amount of residential and employment development that is expected to take place by 2036. The projected growth calculations take into consideration the following factors:

- unconstrained sites.
- deliver various types of dwellings.
- within the precinct. The analysis:
 - demand; and
- and current market feasibility.

> Development on unconstrained sites. Development is projected to occur on the unconstrained sites identified on page 15 of this plan.

С

> The Proposed Future Character and Built Form. The Precinct Plan on page 18 identifies the desired future character and built form throughout the precinct. These building types have been applied to the precinct's

Assumptions. A series of assumptions have been applied to calculate the land areas required for each development type, and the number of dwellings and jobs that could be provided.

Economic Feasibility. An analysis of the housing potential and development feasibility of the precinct's unconstrained sites was undertaken using the Department's Urban Feasibility Model (UFM). The UFM is a strategic planning tool used to determine the likelihood of the current market to

Market Demand. A high level demand analysis has been undertaken to determine the demand for different dwelling types on unconstrained sites

- Assessed the desired future character, built form and housing types proposed under the Precinct Plan, against market conditions and

Identified take-up/realisation rates for each land use within the precinct, which informed the calculation of the projected growth.

> The 'take-up' or 'realisation' rates were informed by several factors, including broader population growth, property sub-markets, historic dwelling activity, the development pipeline, the precinct's dwelling capacity

Infrastructure Analysis

Figure 33 provides a summary of the infrastructure items required to support the projected growth in the precinct. This includes public transport, walking and cycling upgrades, roads and community infrastructure. Services utilities such as water, sewage, electricity and gas will also be upgraded as the growth occurs.

The infrastructure items would be funded and delivered by a range of sources as identified in Figure 33, and would be subject to more detailed investigations to inform the delivery time frames, design and costings.

ltem	Measure	Planning Responsibility	Timing	Funding Mechanism
	Public Transport			
1	Increased rail services to meet the needs of the precinct's growth	TfNSW	Train service levels are reviewed continually by TfNSW. The stopping patterns and level of service will be matched to the growth and function of each precinct	TfNSW delivery responsibility
2	Investigate opportunities to improve direct connections and reduce travel times for the suburban bus network to create a more connected system that provides direct routes to, from and through the corridor	TfNSW	Bus service levels are reviewed continually by TfNSW and RMS. Detailed planning for a new suburban bus route to be investigated based on development in the area.	TfNSW delivery responsibility
3	Potential extension of local bus services to provide a loop service within the precinct	TfNSW	Bus service levels are reviewed continually by TfNSW and RMS.	TfNSW delivery responsibility
4	Kiss and ride facilities on the eastern side of Minto Station	TfNSW/Council	To be determined as precinct develops	Delivery as part of Council's Section 94 Plan/VPA
	Walking & Cycling			
5	New regional cycle routes parallel and perpendicular to the railway line to provide better connections to the station and surrounding area	TfNSW	To be determined as precinct develops	TfNSW funding responsibility
6	 Series of local cycle network improvements, including at: Surrey Street Stafford Street/Monaghan Street Through Coronation Park to Rose Reserve 	Council	To be determined as precinct develops	Delivery as part of Council's Section 94 Plan/VPA
7	Streetscape works such as footpath improvements, pedestrian crossings and refuges, street tree planting, bicycle storage facilities and lighting	Council	To be determined as precinct develops	Delivery as part of Council's Section 94 Plan/VPA
	Roads			
8	Potential new local road connecting Ingleburn and Minto Industrial precincts (John Hely Link Road)	Council	Further local road network investgation to be undertaken by Council as the precinct develops.	Delivery as part of Council's Section 94 Plan/VPA
	Education & Community Infrastructure			
9	Additional teaching spaces and infrastructure at existing primary and high schools	Department of Education	To be determined as precinct develops	Delivered as part of DEC's School Cluster Asset Plan

Figure 33: Infrastructure servicing required in the Minto precinct





© Crown Copyright 2017

Disclaimer

O

While every reasonable effort has been made to ensure that this document is correct at the time of printing, the State of New South Wales, its agents and employees, disclaim any and all liability to any person in respect of anything or the consequences of anything done or omitted to be done in reliance or upon the whole or any part of this document.

Copyright Notice

In keeping with the NSW Government's commitment to encourage the availability of information, you are welcome to reproduce the material that appears in this report for personal, in-house or non-commercial use without formal permission or charge. All other rights are reserved.

If you wish to reproduce, alter, store or transmit material appearing in this document for any other purpose, requests for formal permission should be directed to:

NSW Planning & Environment GPO Box 39 Sydney NSW 2001.

For more information visit: www.planning.nsw.gov.au/greatermacarthur