

Vineyard Precinct

Landowner Information Session October 2013



Purpose of today

- To provide an overview of the planning process and key milestones
- The opportunity to meet the team and ask questions







White Paper - New Planning Reforms

The White Paper

A NEW PLANNING SYSTEM FOR NSW

- Currently transitioning into new planning system
- Flexibility to align with the new system
- Consultation and implementation to align with some key principles in the White Paper:
 - o Community engagement
 - Development feasibility





The planning context

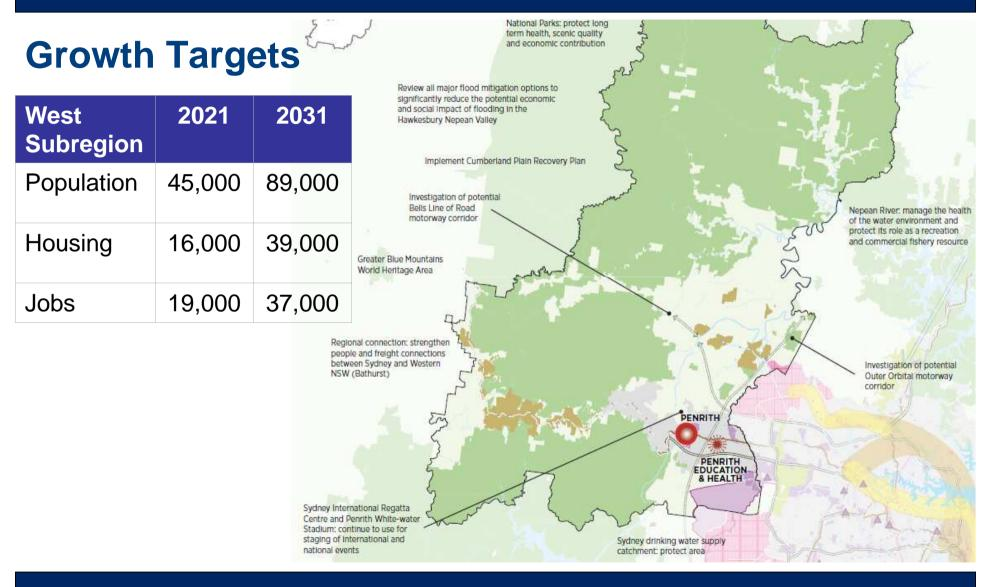
Draft Metropolitan Strategy for Sydney

By 2031, Sydney will have around 1.3 million additional people. Sydney is planning for 506,000 more affordable houses, 2,798,000 new jobs closer to home and easier ways to get around.





West Subregion





The planning context

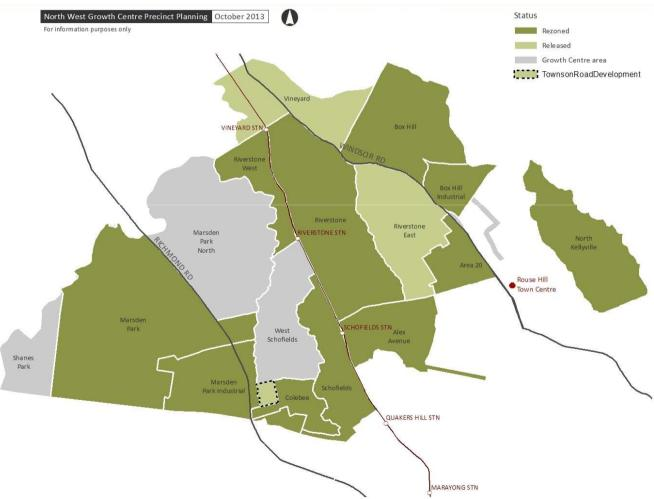
North West Growth Centre

Overall:

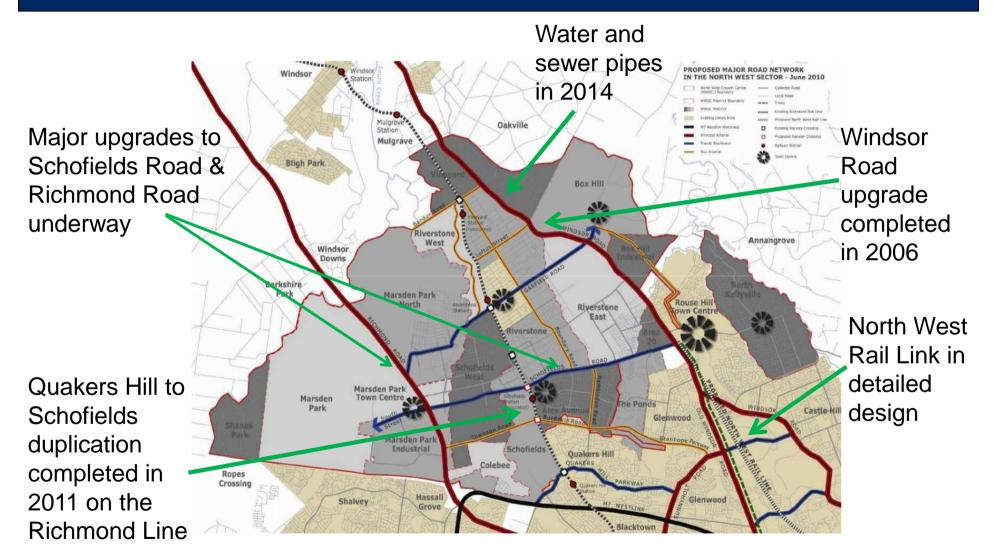
- 10,000 hectares
- 70,000 Houses
- 200,000 People

To date:

- Land rezoned for 47,000 new homes
- 23,000 lots have access to trunk level infrastructure



Infrastructure Context



Planning & Infrastructure



Structure Plan Targets

- 2,500 new homes
- 7,000 new residents
- Neighbourhood level retail
- Well serviced by public and road transport
- Schools, community facilities and open space





The Precinct Planning Process

DPI Partnering with Hawkesbury City Council









Analysis stage

Technical issues:

- Water Management and Flooding
- Commercial and Retail
- Environment and Biodiversity
- Heritage
- Traffic and Transport
- Infrastructure Services and Staging

Community involvement:

- Land owner information sessions: next 2 weeks
- Authority to enter properties for field work
- Inquiry by design workshops: March-April 2014
- Newsletters, web site updates



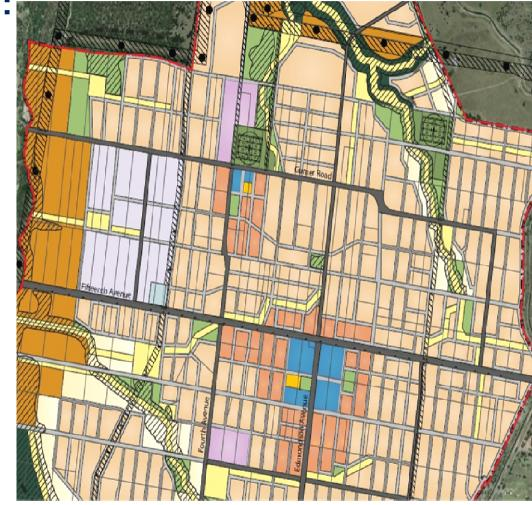


Indicative Layout Plan

A Precinct-wide masterplan:

- Land uses
- Residential densities
- Road layout
- Stormwater management
- Key constraints
- Conservation areas
- Community infrastructure







Exhibition

The draft Exhibition Package:

- Draft SEPP Amendment
- Draft Development Control Plan
- Technical Studies
- Planning Reports
- Local and State Infrastructure Delivery Plans



Exhibition activities:

- Letters to land owners
- Community drop-in sessions
- Meetings
- Written submissions







Precinct Planning

Post Exhibition:

- All submissions reviewed and issues addressed
- Submissions published online
- Submissions report prepared
- Further consultation with stakeholders as needed
- Post-exhibition land owner consultation
- Revisions to draft where required
- Ministerial approval







Anticipated Timing

Planning Commenced August 2013

Inquiry by design workshops early 2014

Exhibition mid to late 2014

Rezoning early 2015



- Project Working Group DPI and Council
 Planning Staff meeting fortnightly
- Project Control Group Senior DPI and Council
 Planning Staff meeting bi-monthly



How will you be involved?

- Direct partnership with Council through the PCG and PWG
- Public information updates throughout the planning process
- Inquiry by design workshops
- Exhibition of draft Precinct Plan for community comment
- Post-exhibition land owner and stakeholder consultation
- Post-gazettal development facilitation





Next steps...

Preparation of:

- Technical studies
- Community workshops
- Draft Indicative Layout Plan
- Draft Precinct Planning Package for Exhibition, including DCP and draft SEPP Amendment





Contact us

Community Relations Team

- Phone: 1300 730 550
- Email: community@planning.nsw.gov.au
- Website: <u>www.gcc.nsw.gov.au</u>

Please fill out the Evaluation Form

