Wilton: Building a great new town

How critical infrastructure will be delivered in Wilton over 20 years



November 2020



The Wilton Growth Area is set to play a key part in the planned growth of Western Sydney, with an expected population of 40,000 and 15,000 new local jobs.

The Wilton 2040 plan outlines how Wilton will develop into a resilient, sustainable community with a diverse range of housing surrounded by green open spaces and protected bushland.

After 20 years of growth, Wilton will be centred around a thriving, liveable town centre providing jobs and services to the wider community. Travelling to and around Wilton will be easier than ever with improved transport links and a network of walking and cycle paths.

Delivery of key infrastructure is a crucial part of the planning for Wilton's growth. The Department of Planning, Industry and Environment is working closely with developers, state government agencies and Wollondilly Shire Council to ensure Wilton gets the infrastructure it needs, when it needs it.

Wilton 2040 - the story so far

In September 2018, the Department released the Wilton 2040 plan, which outlines the vision for the Wilton Growth Area. Since then, the South East Wilton and North Wilton precincts have been rezoned for urban development.

Planning for the Wilton Town Centre Precinct is underway. The proposal to rezone this precinct for urban development will be exhibited in November 2020.

The major town centre at Wilton will include regional facilities, providing services to Wilton and the wider Wollondilly area.

Transport for NSW is investigating new, rapid public transport options to connect communities in Wollondilly and the Southern Highlands with Sydney's electrified rail network. New routes to be explored will include Bargo, Picton and Wilton to Campbelltown.

Sydney Water Corporation (SWC) is developing a 30-year strategy for the whole Macarthur Region that will inform long-term servicing for Wilton, providing a holistic, integrated water management strategy.

What will be delivered

Key infrastructure identified in Wilton 2040 includes:

- upgrades to the Wilton Interchange and Picton Road, and new on- and off-ramps connecting to the Hume Motorway at North Wilton
- pedestrian and cycling networks connecting across Wilton
- a new kindergarten to Year 12 public school at Wilton Town Centre
- Land in South East Wilton and North Wilton for future education purposes
- playing fields adjoining new schools connected to a network of local parks
- public transport interchange in the Wilton Town Centre
- community and health care facilities in the Wilton Town Centre
- community facilities in local town centres in South East Wilton, North Wilton and West Wilton
- protection of conservation areas through preservation of land and a contribution to biodiversity measures (SIC)

Sydney Water Corporation is undertaking planning and design for water, wastewater and recycled water infrastructure needed to support growth in Wilton. The pace of planning, design and delivery work is guided by developers, and all interim infrastructure is at the developers' expense. Infrastructure to service the Wilton Growth Area will be planned, designed and delivered over three stages.

PAYING FOR INFRASTRUCTURE

Special Infrastructure Contributions Plan

Special Infrastructure Contribution plans (SICs) are a mechanism used by the NSW Government to ensure developers contribute to the cost of delivering the infrastructure required to support growing communities, coordinated in time with demand.

SIC contributions are either payable as a monetary contribution (developer pays the SIC rate) or by delivering works-in-kind (developer undertakes works based on the SIC infrastructure schedule).

The Department exhibited a draft SIC plan for the Wilton Growth Area in September 2018. Developers at Wilton have also either entered into or are negotiating Voluntary Planning Agreements (VPAs) with the Department to fund infrastructure in accordance with the draft Wilton SIC.

SICs ensure infrastructure funding and delivery are coordinated with development. The Wilton SIC will bring the Wilton 2040 plan to fruition.



Wollondilly Shire Council's Local Contributions Plan

Complementing the SIC Plan developed by the Department, Wollondilly Shire Council has adopted the Wollondilly Contributions Plan (Council CP), which was adopted by Council in May 2020.

The plan's proposed infrastructure schedule identified \$346 million in new local infrastructure to support Wilton's future growth. This includes:



for transport infrastructure, including 10km of new collector roads, road upgrades and intersection upgrades

for social infrastructure, including a leisure centre, community hub and three neighbourhood centres

\$212m

for open space development, including 17 local parks, 16 neighbourhood parks and \$4 million for plan administration and management.

Developers are required to contribute funds to Council under the Council CP to deliver local infrastructure items as development occurs. The exhibited Wilton SIC is levied on residential development and provides for developer contributions of \$771 million towards the cost of delivering required infrastructure to support the growing community of Wilton, including:

\$655m

Roads, intersections, bridges and cycleway improvements

\$65m Biodiversity conservation and regional open space

\$31.2m Education

\$5m Bus infrastructure

\$750,000 Health facilities

\$625,000 Emergency services

\$14m Planning and delivery



Timing of infrastructure

The Department has been working with Wollondilly Shire Council, state agencies and major landowners in Wilton to determine the staging and prioritisation of critical transport and social infrastructure in Wilton.

This assessment consists of four components: a background review of existing studies; review of landowner VPAs and staging plans; SIC infrastructure analysis; and SIC cashflow analysis. The key infrastructure items and timing of their delivery are shown in the maps and tables below.

Wilton 20 years of growth

Т

DOUGLAS PARK

HUNENOORNE

Infrastructure delivered by 5 years

WILTON PARK ROAD

PICTONROAD

5

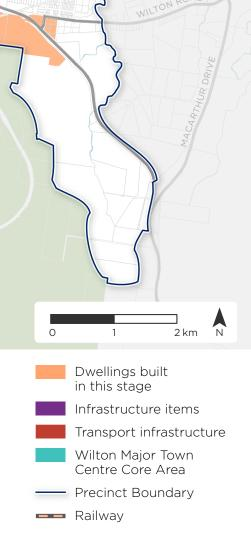
2, 3

7

1

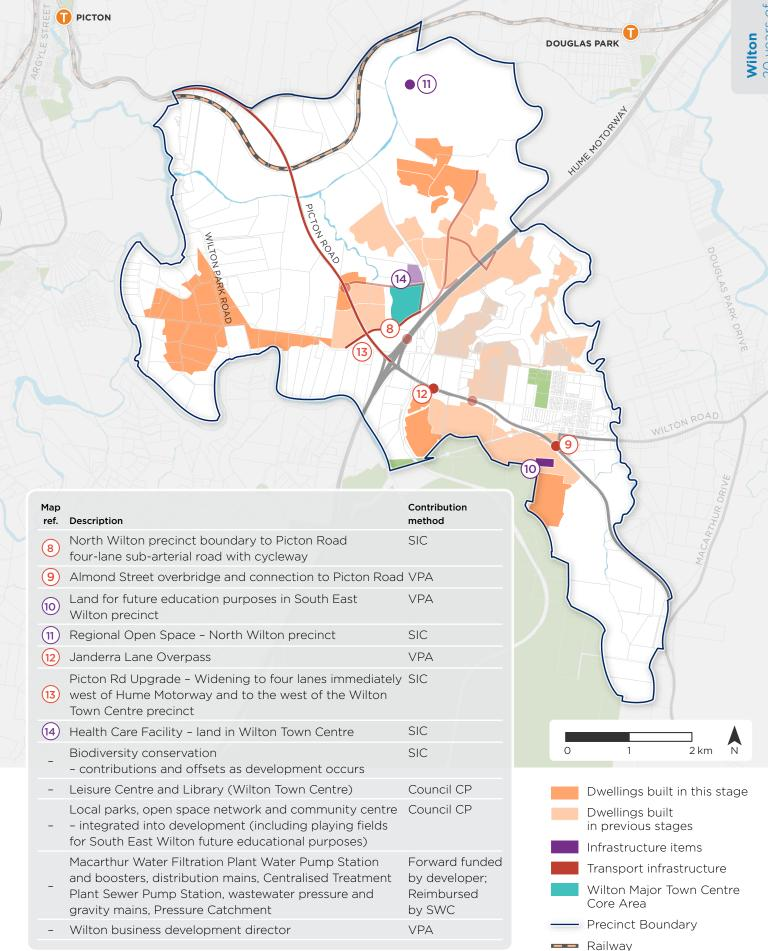
Dwellings built: 5,425

Map ref.	Description	Contribution method
1	Pembroke/Picton Road Intersection upgrade	VPA
2	K-12 School site - land in Wilton Town Centre	VPA
3	Land in Wilton Town Centre for community facilities and open space/playing fields	Council CP
4	Hume Motorway northern on- and off-ramps	VPA
5	Local road and cycling access to Wilton Town Centre	Council CP
6	North Wilton to Wilton Town Centre Precinct boundary four-lane sub-arterial road with cycleway	SIC
7	Wilton Town Centre local road, pedestrian and cycling access across Hume Motorway (location indicative)	SIC
-	Biodiversity conservation - contributions and offsets as development occurs	SIC
-	Local parks, open space network and community centre - integrated into development	Council CP
-	Water reservoirs – 12ML potable water and 8ML recycled water, transfer and distribution mains, Transfer Water Pump Station and pressure reduction valves. Packaged Treatment Plants (if requested by developers)	Forward funded by developer; Reimbursed by SWC



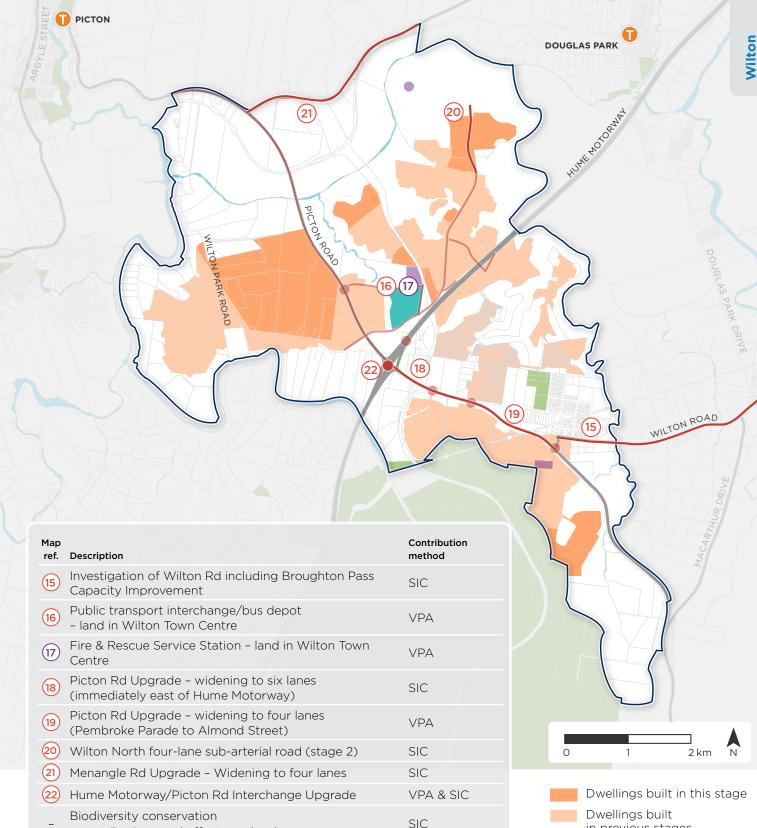
20 years of growth

Infrastructure delivered by 10 years Estimated dwellings built: 9,784



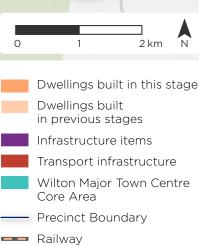
20 years of growth

Infrastructure delivered by 15 years Estimated dwellings built: 12,702



- contributions and offsets as development occurs
- Local parks, open space network and community centre - integrated into development
- Water reservoirs 6ML potable water and 4ML recycled
 water, transfer and distribution mains, Sewer Pump
 Station, pressure and gravity mains, Pressure Catchment

² Council CP Forward funded by developer; Reimbursed by SWC



Wilton 20 years of growth

Т

DOUGLAS PARK

HUMENORNE

(24

25

Infrastructure delivered by 20 years Estimated dwellings built: 15,000

WILTON PARK ROAD

(27)

PICTON ROAD

(23)

26

Map ref.	Description	Contribution method
23	West Wilton four-lane sub-arterial road with potential future Tahmoor Link (subject to Picton Road by-pass route)	SIC
24	Wilton North four-lane sub-arterial road (stage 3)	SIC
25	Land for future education purposes in Wilton North Precinct	VPA
26	Picton Road west of interchange widening to six lanes	SIC
27	West Wilton sub-arterial road river crossing (subject to Picton Road by-pass route)	SIC
28	Sub-arterial road Maldon-Dombarton rail line bridge crossing	SIC
-	Biodiversity conservation - contributions and offsets as development occurs	SIC
-	Local parks, open space network and community centre - integrated into development (including playing fields for Wilton North future educational purposes)	Council CP
-	Local parks and open space network - integrated into development	Council CP
-	SWC ultimate solution including local wastewater treatment plant and maximisation of recycled water	Forward funded by developer; Reimbursed by SWC





Living and working in Wilton

Wilton will become a fully developed new town, with a diversity of dwellings and local job opportunities, set in a green and inviting place.

Well-situated local public schools in new residential neighbourhoods will encourage kids to ride or walk to school. Open space networks will add to the liveability of Wilton.

Retailing, community and commercial areas will deliver services at a scale ranging from neighbourhood and local centres to the major Wilton Town Centre, which will also draw people from wider Wollondilly, Greater Macarthur and the Illawarra.

State and local infrastructure will combine to be the glue that binds this new community together.





Call 1300 305 695

Visit planning.nsw.gov.au/wilton

Email planning@planning.nsw.gov.au



Department of Planning, Industry and Environment

Locked Bag 5022 Parramatta NSW 2124

