

Canterbury Rd Elevation

Explore 'street wall' concept for suitability/compliance with ADG

**** Canterbury ****

\\ Corridor Strategy \\

\\ Page 13 \\

\\ Tribe Studio \\

4.3 DENSITY

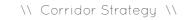


Location



Existing View from river front

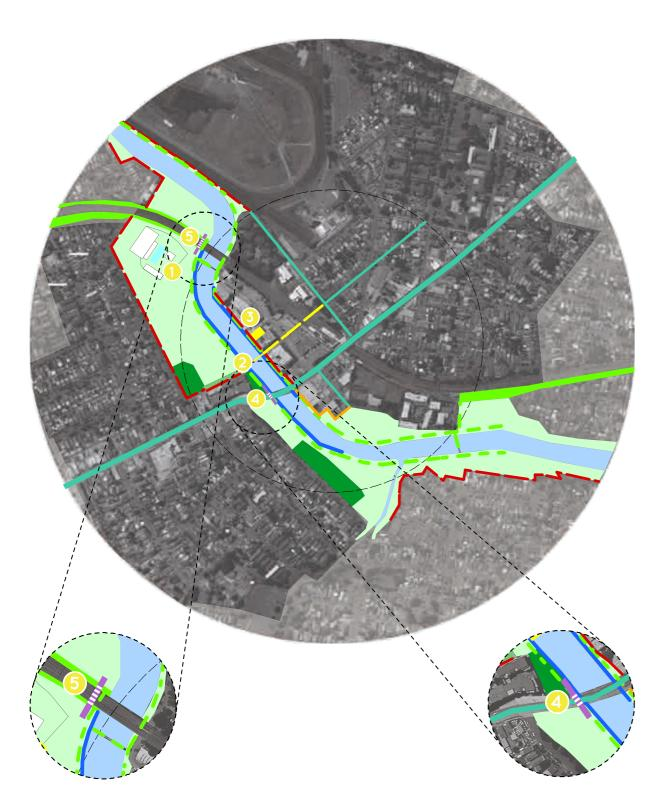
**** Canterbury ****



\\ Page 14 \\ \ \ Tribe Studio \\



Proposed View from river front towards Canterbury Road. Increased density at waterfront. Landscape walks to waterfront paths including strategy for publiciprivate interface.



- Sites within park boundaries to be reconsidered
- Open up rail corridor landscape zone/future bike path
- Cooks River bike path, rail corridor bike path detours along river. Consider diverting bike path to South of river where there is more space.
- Park to urban interface edge condition improvements including street edge treatment and treatment of private land/fence interface
- Park to water edge condition improvements including planting, balustrading, platforms/widening, active and passive recreation uses at river edge

Projects:

- Pool upgrade with public access reorientated to face
 park
- 2 New pedestrian bridge access and path to align with new high street
- 3 New cultural/youth centre
- 4 New/improved underpass to Canterbury Road
- 💪 New underpass to railline.

- Key streets connecting town centre with parkland amenity to have linking landscape quality and generous street planting creating shade, precinct identity, great pedestrian environments and continuous green canopy
- Controls required for new urban edge condition at proposed higher-density site interface. Consider reorientating housing to face river
- New underpasses to Canterbury Road and Rail

 Corridor to connect riverside paths and facilitate

 continuous exercise loops

The proposal is for a series of improvements to the River Front parks in Canterbury.

Firstly, connections on the South side of the river should be improved, allowing access across Canterbury Road and under the rail corridor at the north of Tasker Park. Connecting these points will facilitate cycling/running loops in the Canterbury area.

Secondly, private land within the park boundaries of Tasker Park and Saint Mary McKillop Reserve should be considered to increase parkland, improve access to parkland and remove the ad hoc residential fence edge condition where park meets single private subdivision.

Edge conditions are generally poor. There is a consistently unsophisticated relationship between the parks/river side paths and the river's edge. This should be revisited as a project with the aim of providing access to the water's edge, variety, landscaping and amenity.

The proposal also includes the improvement of edges with the private domain. Where river-side parks meet private houses, there is an ad-hoc collection of different fence types, unfitting to amajor public place.

In particular, the edge conditions on the North side of the River at Tasker Park are poor. New residential flat buildings meet the ground poorly, compromising the public domain. Edges should be redesigned, including opportunities for public art, active uses like wall climbing, skate facilities, platforms and widening of the path over the river and a new bridge connecting the busy, narrow, currently unpleasant North side of the River with the open, underutilized, expansive South side of the river.

The proposal also calls for an extensive landscape plan for Canterbury introducing street planting.







Existing view from Tasker Park

Existing view from St Mary McKillop Reserve

\\ Canterbury \\
\\ Page 16 \\
\\ Tribe Studio \\

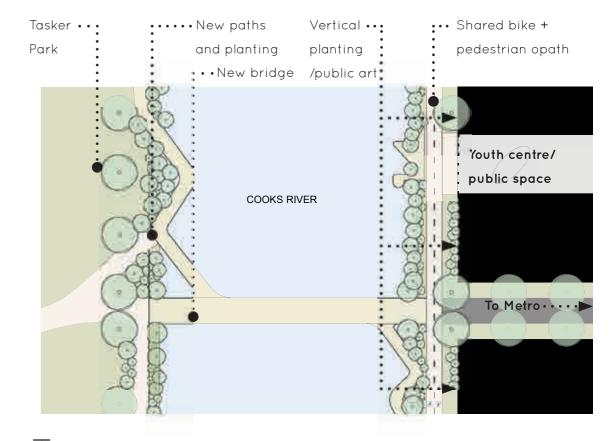
Development

New edge condition - access
to waterfront, shade, variety

Convert existing
warehouse to public
space

YOUTH CENTRE

Proposed Sections Tasker Park/River



Proposed Sections Tasker Park/River

NOTE: Existing new development is too close to riverfront. Future development subject to improved controls

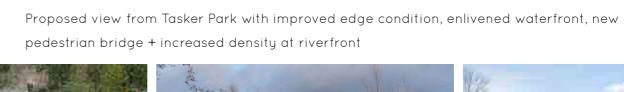
nproved controls \\ The Proposal \\

\\ River Front Parks \\

















Precedents - River edge

Location


Examples of active and passive angagement with the river front

**** Canterbury ****

\\ Corridor Strategy \\

\\ Page 17 \\

\\ Tribe Studio \\





**** Canterbury **** \\ Corridor Strategy \\

\\ Page 18 \\ \\ Tribe Studio \\



Proposed View with youth centre and improved edge condition. New landscaping, platforms over river, planting, public art and improved existing residential edge



Location



Existing view along North side of Cooks River looking towards Canterbury Rd





Proposed view with improved edge condition



Precedents - River front parks

Active engagement / recreation / youth activity

**** Canterbury ****

\\ Corridor Strategy \\

\\ Page 19 \\ \\ Tribe Studio \\



Location





Existing View on Burna St looking towards Canterbury Rd Proposed View with increased density at park edge, overlooking park and river

