

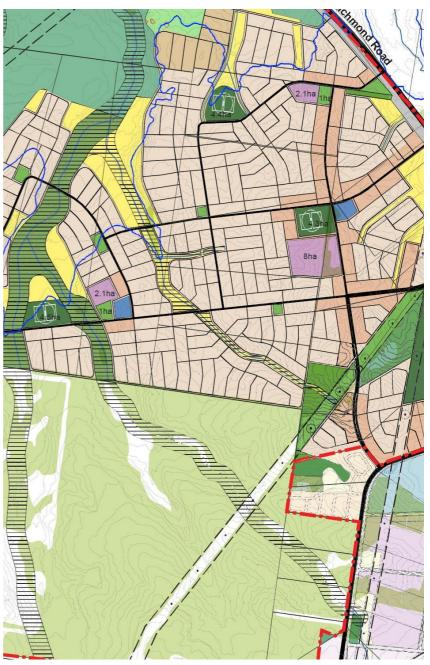
## Marsden Park Precinct Bushfire Assessment

Prepared for Winten Property Group

April 2012









## **Marsden Park Precinct**

#### **Bushfire Assessment**

PREPARED FOR	Winten Property Group
PROJECT NO	11SYDBUS-0019
DATE	April 2012

#### **DOCUMENT TRACKING**

ITEM	DETAIL
Project Name	Marsden Park Precinct Bushfire Assessment
Project Number	11SYDBUS-0019
File location	G:\Synergy\Projects\11SYDBUS\11SYDBUS-0019 Marsden Park Precinct Bushfire Assessment\Report\Draft Reports
Prepared by	AP
Approved by	NK
Status	Draft
Version Number	4
Last saved on	11 April 2012

#### **ACKNOWLEDGEMENTS**

This document has been prepared by Eco Logical Australia Pty Ltd with support from Winten Property Group.

#### Disclaimer

This document may only be used for the purpose for which it was commissioned and in accordance with the contract between Eco Logical Australia Pty Ltd and Winten Property Group. The scope of services was defined in consultation with Winten Property Group, by time and budgetary constraints imposed by the client, and the availability of reports and other data on the subject area. Changes to available information, legislation and schedules are made on an ongoing basis and readers should obtain up to date information.

Eco Logical Australia Pty Ltd accepts no liability or responsibility whatsoever for or in respect of any use of or reliance upon this report and its supporting material by any third party. Information provided is not intended to be a substitute for site specific assessment or legal advice in relation to any matter. Unauthorised use of this report in any form is prohibited.

## Contents

C	ontents		iv
E	cecutive S	ummary	6
1	lr	ntroduction	7
	1.1 A	ims and Structure of Report	7
	1.2	itudy Area	7
	1.3 F	Proposed Land Uses	7
	1.4 L	egislative Requirements	8
	1.4.1	Environmental Planning and Assessment Act 1979	8
	1.4.2	Threatened Species Conservation Act 1995	8
	1.4.3	Rural Fires Act, 1997	9
2	В	Sushfire Hazard Assessment	11
	2.1 F	uture Bushfire Hazard	11
3	F	Planning for Bushfire Protection (2006) Assessment	13
	3.1 A	ssessment Framework	13
	3.1.1	Residential	13
	3.1.2	Special Fire Protection Purpose (SFPP)	13
	3.1.3	Industrial, Commercial, Other Development	14
	3.2 E	sushfire Protection Measures	14
	3.2.1	Asset Protection Zones (APZs)	15
	3.2.2	Construction Standards	16
	3.2.3	Emergency Access/Egress	16
	3.2.4	Supply of Services	18
4	N	lanagement Requirements	19
	4.1.1	APZ Creation/Maintenance	19
	4.1.2	Vegetation Management	19
	4.1.3	Building Maintenance	19
	4.2 F	rotected Vegetation	20
	4.2.1	Fire Frequency	20
	4.2.2	Fire Seasonality	21
	4.2.3	Fire Intensity	21
5	F	Planning Controls	22
6	lr	ndicative Lavout Plan Assessment	23

6.1	APZ Assessment Of the ILP	23
6.2	Conformance to the Planning Principles of PBP	23
7	Development Staging	26
8	Conclusions	27
Referen	ices	28
Appendi	ix 1 – PBP 2006 Public Road Specifications	29
Appendi	ix 2 – PBP 2006 Property Access Specifications	31

## **Executive Summary**

This report considers the bushfire hazard affecting the Marsden Park Precinct of the North West Growth Centre and identifies limitations to development as well as integrated bushfire and environmental management actions. The bushfire hazard across the site is generally considered to be low-moderate, reflecting the flat topology across the majority of the site and the predominance of grazed grassland (managed, non-wooded) vegetation. This report demonstrates that development at the subject site can meet the requirements of *Planning for Bushfire Protection* (PBP) (NSW RFS 2006a) given the incorporation of a number of strategies designed to minimise the risk from bushfire.

A number of strategies have been provided in the form of planning controls such that the risk from bushfire can be minimised and further that the approvals process can be streamlined. Further, the Indicative Layout Plan (ILP) has been assessed against the requirements of PBP and it has been demonstrated that these requirement can and are met by the ILP.

Asset Protections Zones (APZ) are a key component of bushfire planning and the issue which often has the greatest impact on development yields. Based on the bushfire hazard analysis, APZs have been recommended according to the specifications contained within PBP 2006. These have been mapped against the ILP to demonstrate where they are required and their width.

For a variety of reasons, the provision of a perimeter road is deemed essential and it is anticipated that in most situations, required APZs can be wholly – or largely contained within the perimeter road reserve and standard setbacks. Therefore, for urban design inputs, it is likely that provision of an adequate perimeter road system will meet setback, access and egress requirements. The RFS specifications for the road network are outlined in section 3 of this document. The ILP provides a well-designed road network providing adequate emergency access/egress and perimeter roads along the development-hazard interface sufficient to satisfy PBP requirements.

Water supply is to be via a ring main system, engineered to the requirements of AS 2419.1-1994 Fire Hydrant Installations (SAI Global, 1994).

With regards to construction, later stages of site development will need to consider the requirements of Appendix 3 of PBP 2006 and AS 3959-2009 Construction of Buildings in Bushfire Prone Areas (SAI Global, 2009).

The assessment outlined in this report has demonstrated that the ILP can meet the requirements of PBP 2006.

## 1 Introduction

#### 1.1 AIMS AND STRUCTURE OF REPORT

The overarching aim of this report is to identify potential bushfire constraints to future development of the Marsden Park Precinct (hereafter referred to as the Precinct) to inform the Precinct planning process and for inclusion in the rezoning application.

The objectives of the report are to:

- 1. Ensure statutory requirements for bushfire protection are identified and can be met; and
- 2. Achieve innovative management frameworks across bushfire and vegetation issues which enable long term conservation and management of these issues while facilitating development outcomes for the site.

The report assesses the potential bushfire hazard across the site, in the context of existing remnant vegetation. It then identifies planning requirements as per *Planning for Bushfire Protection* (PBP) (NSW RFS 2006a).

Management of Asset Protection Zones (APZ) and environmental areas are considered. The location of emergency response facilities is mapped and the potential for future emergency response resources is discussed. Potential planning controls that integrate with PBP 2006 are also presented as are requirements for staged development.

#### 1.2 STUDY AREA

The Precinct is in Marsden Park, Western Sydney, within the southern portion of the North West Growth Centre. The Precinct is roughly bounded by Richmond Road, Stony Creek Road, Vine Street West, Bells Creek and South Creek. The Precinct is around 1,801 hectares in size.

The Precinct currently consists primarily of grazed farmland, low density rural residential properties and a large Nature Reserve (former Airservices land). Vegetation exists in remnant patches along waterways and sparsely interspersed among grazing paddocks as well as backyards with scattered canopy trees. The former Airservices land in the south of the Precinct contains largely intact remnant native vegetation.

#### 1.3 PROPOSED LAND USES

The proposed land uses are identified in the Indicative Layout Plan (Figure 1) and these are proposed to be given statutory weight via an amendment to the Growth Centres SEPP. The proposed land uses include:

- Large Lot Residential
- Low Density Residential
- Medium Density Residential
- High Density Residential
- Retail/Commercial
- School

- Mixed Use Zone
- Richmond Road Reserve
- Substation
- Sporting Fields
- Local Park
- Private Open Park
- Water Management
- Environmental Living

#### 1.4 LEGISLATIVE REQUIREMENTS

#### 1.4.1 Environmental Planning and Assessment Act 1979

The NSW *Environmental Planning and Assessment Act 1979* (EP&A Act) is the principal planning legislation for the state, providing a framework for the overall environmental planning and assessment of development proposals. Various legislation and instruments, such as the NSW *Threatened Species Conservation Act 1995* (TSC Act) and Rural Fires Act 1997 (RF Act) are integrated with the EP&A Act.

In the Sydney Region Growth Centres, statutory plan making is undertaken via amendments to the State Environmental Planning Policy (Sydney Region Growth Centres) 2006 which is an environmental planning instrument under the EP&A Act. A Growth Centres Development Code guides the planning process in the growth centres and requires consideration of bushfire threat. The Code recognises that bushfire protection measures are essential for any new development in close proximity to bushfire hazards and refers to principles in Planning for Bushfire Protection (2001). That document has since been updated and is now known as Planning for Bushfire Protection PBP (NSW RFS 2006a) and includes the following requirements:

- 1. Provision of a perimeter road with two way access which delineates the extent of the intended development;
- 2. Provision, at the urban bushland interface, for the establishment of adequate asset protection zones for future housing;
- 3. Specifying minimum residential lot depths to accommodate asset protection zones for lots on perimeter roads;
- 4. Minimising the perimeter of the area of land, interfacing the hazard, which may be developed;
- 5. Introduction of controls which avoid placing inappropriate developments in hazardous areas; and
- 6. Introduction of controls on the placement of combustible materials in asset protection zones.

#### 1.4.2 Threatened Species Conservation Act 1995

The *Threatened Species Conservation Act* 1995 (TSC Act) aims to protect and encourage the recovery of threatened species, populations and communities listed under the Act. The TSC Act is integrated with the EP&A Act and requires consideration of whether a development (Part 4 of the EP&A Act 1974) is likely to significantly affect threatened species, populations and ecological communities or their habitat.

In relation to bushfire, the TSC Act identifies high frequency fire regimes as a key threatening process.

#### 1.4.3 Rural Fires Act, 1997

Bushfire issues are regulated by the *Rural Fires Act, 1997* (RF Act). Both the EP&A Act and the RF Act were modified by the Rural Fires and Environmental Assessment Legislation Amendment Act, in 2002 to enhance bushfire protection through the development assessment process (NSW RFS 2006a).

Key requirements of the RF Act include:

- 1. The need for a Bushfire Safety Authority to be issued by the RFS under section 100B of the RF Act for any development applications for subdivision (therefore considered integrated development); and
- All landowners to exercise a duty of care to prevent bushfire from spreading on or from their land under section 63 of the RF Act. This relates to the appropriate provision and maintenance of APZs, landscaping and any retained vegetation when developing land (NSW RFS 2006a).

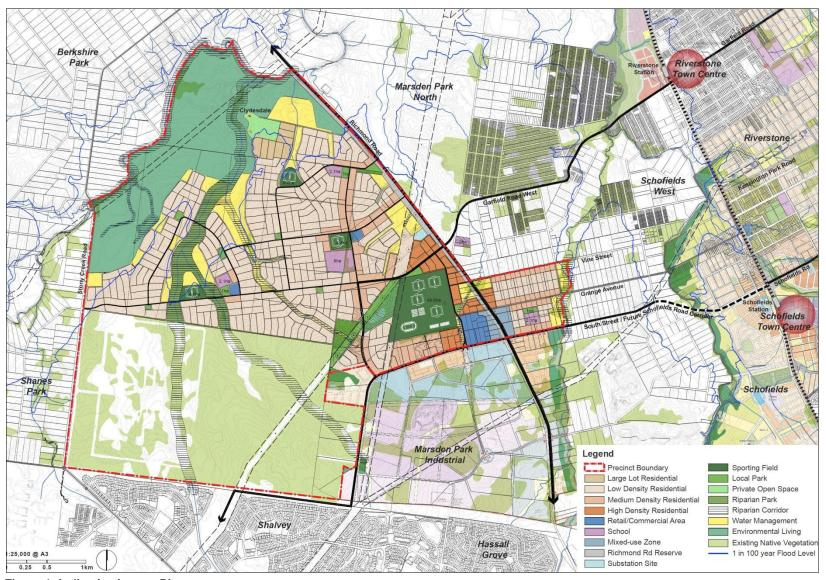


Figure 1: Indicative Layout Plan

© ECO LOGICAL AUSTRALIA PTY LTD

### 2 Bushfire Hazard Assessment

The existing bushfire hazard affecting the Precinct was assessed during site inspections and using recent aerial photographs for at least a distance of 140m from the subject site (in line with PBP 2006). The purpose of this assessment was to identify the potential bushfire threat from both within and outside of the Precinct and to allow for a prediction of required asset protection zones for future development. The method used for this assessment relies on consideration of vegetation and slope and is outlined below along with results.

#### **Vegetation**

Existing vegetation was assessed according to Keith (2004) (Figure 2). Intact bushfire prone vegetation across the study area currently consists of patches of native vegetation communities that classify to the vegetation formations of Woodland, Freshwater Wetland, Forested Wetland and Forest. Patches of vegetation less than 1 ha in size were treated as Low Hazard vegetation in line with PBP2006.

The remaining land consists primarily of grazed farmland and rural-residential lots with highly managed understory and little or no midstorey trees or shrubs. As such, these areas were not mapped as being bushfire prone. However, if the current management practices for these areas were to cease or change, these areas would increase in fuel load and need to be considered as bushfire hazards.

#### Slope

Slope was assessed across the site using 10m contour data. Slope generally runs from south to north and is less than 5 degrees across the entire Precinct.

#### Results of Hazard Assessment

In comparing the assessed bushfire hazard for the site with other environments across the state, the site is considered to have a low-moderate relative hazard rating. Relative hazard for the site has been assessed based on the slope, vegetation and required residential APZ widths according to PBP 2006. Figure 2 gives an indication of the required APZ widths for the existing vegetation within the Precinct (see section 3.2.1) however the APZs required for the IPA are assessed in Section 6 and Figure 3.

The analysis has also considered the relative topographic position that bushfire prone vegetation may have to potential development. The indicative APZ widths assume that vegetation is downslope from development. As fires burn much slower and at a much lower intensity when travelling down hill, where bushfire prone vegetation is located upslope from development, a reduced APZ is appropriate.

#### 2.1 FUTURE BUSHFIRE HAZARD

The above hazard assessment is based solely on the current remnant vegetation. Once development begins, some areas will be reserved for vegetation conservation, some cleared, and others regenerated/revegetated. Final APZ requirements can only be determined in conjunction with the ILP and proposed management framework for retained lands. Therefore consideration needs to be given to potential future areas of vegetation through revegetation or regeneration. Section 6 of this report assesses the Indicative Layout Plan including the proposed management framework for retained lands and specifies appropriate protection measures for all areas based on the proposed framework.

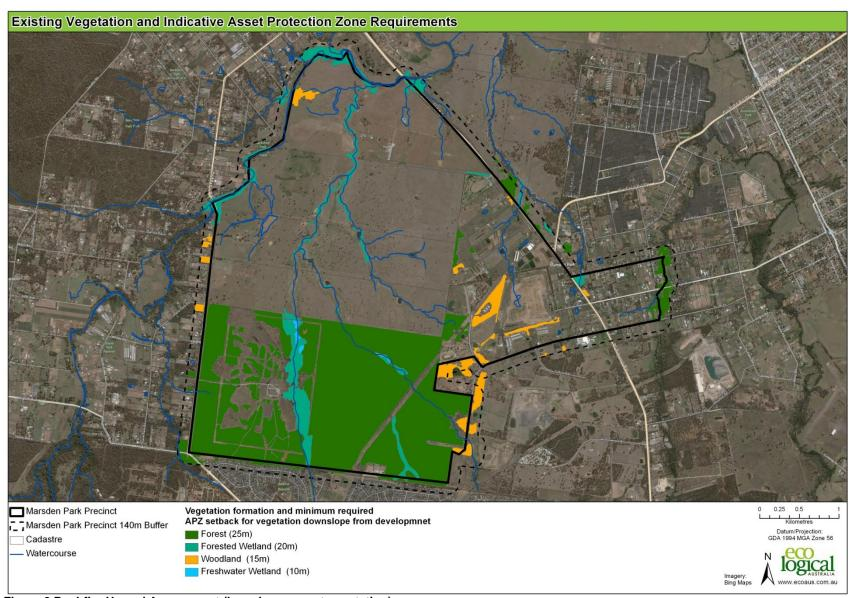


Figure 2 Bushfire Hazard Assessment (based on current vegetation)

© ECO LOGICAL AUSTRALIA PTY LTD

## 3 Planning for Bushfire Protection (2006) Assessment

#### 3.1 ASSESSMENT FRAMEWORK

The following section outlines how the various types of development proposed for the site (through the rezoning) will be assessed if the proposed rezoning is approved.

#### 3.1.1 Residential

Residential development will be assessed under section 100B of the RF Act and a Bush Fire Safety Authority (BFSA) must be obtained from the NSW Rural Fire Service (RFS) at subdivision and/or DA stage'. Section 100B of the RF Act specifies conformance with the intent and performance criteria of the Bushfire Protection Measures outlined in PBP. The bushfire protection measures relevant to 100B of the RF Act within PBP 2006 are listed below:

- The provision of clear separation of buildings and bushfire hazards, in the form of fuel-reduced APZ (and their subsets, inner and outer protection areas and defendable space);
- Construction standards and design;
- Appropriate access standards for residents, fire fighters, emergency service workers and those involved in evacuation;
- Adequate water supply and pressure;
- Emergency management arrangements for fire protection and/or evacuation; and
- Suitable landscaping, to limit fire spreading to a building.

#### 3.1.2 Special Fire Protection Purpose (SFPP)

SFPP development includes developments where occupants may be more vulnerable to bushfire attack, such as:

- a school,
- a child care centre,
- a hospital (including a hospital for the mentally ill or mentally disordered),
- a hotel, motel or other tourist accommodation,
- a building wholly or principally used as a home or other establishment for mentally incapacitated persons,
- housing for older people or people with disabilities within the meaning of State Environmental Planning Policy No 5 - Housing for Older People or People with a Disability (now State Environmental Planning Policy (Seniors Living)).,
- a group home within the meaning of State Environmental Planning Policy No 9 Group Homes,
- a retirement village,
- any other purpose prescribed by the regulations. (Section 100B (6) of the RF Act).

For these developments the specific objectives of SFPP developments within PBP should be followed in addition to the requirements for residential developments. The specific objectives for SFPP developments are:

- Provide for the special characteristics and needs of occupants. Unlike residential subdivisions,
  which can be built to a construction standard to withstand the fire event, enabling occupants
  and firefighters to provide property protection after the passage of fire, occupants of SFPP
  developments may not be able to assist in property protection. They are more likely to be
  adversely affected by smoke or heat while being evacuated.
- Provide for safe emergency evacuation procedures. SFPP Developments are highly dependent on suitable emergency evacuation arrangements, which require greater separation from

bushfire threats. During emergencies, the risk to firefighters and other emergency services personnel can be high through prolonged exposure, where door-to-door warnings are being given and exposure to the bushfire is imminent

#### 3.1.3 Industrial, Commercial, Other Development

Commercial, employment and/or industrial uses are classified in PBP 2006 as 'Other Development'. As such these developments need to satisfy the aims and objectives of PBP and the proposal will need to incorporate these considerations along with an adequate combination of relevant bushfire protection measures (BPM). Generally, the BPMs listed in PBP 2006 for residential development can be used as a guide and are discussed in the following sections. The aim and objectives of PBP 2006 are as follows.

#### Aim of PBP

to use the NSW development assessment system to provide for the protection of human life (including firefighters) and to minimise impacts on property from the threat of bush fire, while having due regard to development potential, on-site amenity and protection of the environment.

#### **Objectives of PBP**

- (i) afford occupants of any building adequate protection from exposure to a bush fire;
- (ii) provide for a defendable space to be located around buildings;
- (iii) provide appropriate separation between a hazard and buildings which, in combination with other measures, prevent direct flame contact and material ignition;
- (iv) ensure that safe operational access and egress for emergency service personnel and residents is available;
- (v) provide for ongoing management and maintenance of bush fire protection measures, including fuel loads in the asset protection zone (APZ); and
- (vi) ensure that utility services are adequate to meet the needs of firefighters (and others assisting in bush fire fighting).

#### 3.2 BUSHFIRE PROTECTION MEASURES

The bushfire protection measures described in PBP are an effective way to design developments to minimise the risks from bushfire and to ensure that the aims and objectives of PBP are met.

The following key elements are required to be addressed in bushfire assessments:

- Asset Protection Zones (APZs) and ongoing vegetation management
- 2. Access/egress and emergency management arrangements
- 3. Water supply
- 4. Construction standards
- 5. Infrastructure (utilities)

#### 3.2.1 Asset Protection Zones (APZs)

APZs are areas located between bushfire hazards and development to provide a defensible space in which to undertake emergency operations and to provide a buffer from direct flame contact, radiant heat, smoke and embers.

The width of APZs is based on a combination of:

- Vegetation formation
- Slope
- Topographic position (i.e. if the asset is above, or below the hazard)
- Fire Danger Index (FDI)

The appropriate fire (weather) area for the site was assessed, according to Table A2.3 in PBP. An FDI rating of 100 has been applied to the Greater Sydney Region of NSW, including this Precinct. The FDI index is a relative number (1 to 100) providing an evaluation of suppression difficulty or rate of spread for specific combinations of wind speed, fuel and fuel moisture.

Vegetation across the Precinct currently consists predominantly of managed grassland/pasture with patches of bushfire prone vegetation and one large block of bushfire prone vegetation in the former Airservices land. The bulk of the bushfire prone vegetation meets the 'Forest' vegetation formation classification according to Keith (2004). In addition, there is patchy and disturbed 'Forested Wetland' vegetation following the creek lines and a number of patches of 'Woodland' vegetation formation.

Grassland across the Precinct is currently actively grazed and as such is not currently considered bushfire prone. Should current grazing practices stop, and the grass be allowed to regenerate, the grassland would become a hazard and a suitable APZ must be provided between the grassland and any future development. The RFS currently seek a 20m APZ for all unmanaged grassland areas.

APZs meeting 'acceptable solution' requirements for residential development have been assessed across the Precinct (Figure 3) based on the widths in Table 1 below. Although 'alternate solutions' are possible in some circumstances, the RFS at this stage of the planning process will only accept 'acceptable solutions' for APZ widths. All APZs are required to be located within the bounds of any proposed development. Thus rezoned areas should be designed to permit appropriate APZs to be located within the proposed zoning and within the boundary of the Precinct. Further, they should not impinge onto land reserved for conservation or riparian management.

Table 1 PBP 2006 APZ Requirements for Residential Development (and SFPP)

Slope (degrees) & Direction*	Woodland (Keith 2004)	Forest (Keith 2004)	Forested Wetland (Keith 2004)	Freshwater Wetland (Keith 2004)	Low Hazard (PBP 2006)
Upslope/flat	10m (40m	20m (60m	15m (50m	10m (35m	10m (30m
	SFPP)	SFPP)	SFPP)	SFPP)	SFPP)
Downslope	15m (50m	25m (70m	20m (60m	10m (35m	10m (40m
>0 – 5	SFPP)	SFPP)	SFPP)	SFPP)	SFPP)

<sup>\*</sup>Direction is classified in PBP. Downslope refers to vegetation that is topographically lower than the development.

Under PBP 2006, APZs only comprise Inner Protection Areas (IPA). If the minimum APZs identified above are implemented, in many cases, residential buildings immediately adjacent to the APZ will require construction to BAL40 of *AS3959-2009*. If lower construction standards are desirable, APZ widths should be increased to those shown in Table 2 below.

The size of each zoning parcel shown on the Indicative Layout Plan (Figure 1) is adequate to accommodate the required APZs and is assessed in detail in Section 6.

#### 3.2.2 Construction Standards

Construction of new residential dwellings must comply with the Appendix 3 of PBP 2006 and AS3959-2009 Construction of Building in Bushfire Prone Areas (SAI Global, 2009). An assessment of construction standards will be required for any development application concerning residential dwellings. The APZs recommended in Figure 3 provide the minimum setback required to keep development outside of the flame zone. As such, if lower construction standards are desirable, setback/APZ widths should be increased beyond those shown. Required setbacks for various Bushfire Attack Level (BAL) construction standards are shown in Table 2 below.

Table 2 AS3959-2009 BAL Level for Residential Development.

Vegetation and Slope	BAL 40	BAL 29	BAL 19	BAL 12.5	BAL Low	
FOREST and FORESTED	FOREST and FORESTED WETLAND					
Upslope/flat	19m - <25m	25m - <35m	35m - <48m	48m - <100m	>100m	
Downslope >0 - 5°	24m - <32m	32m - <43m	43m - <57m	57m - <100m	>100m	
WOODLAND	'	1	1			
Upslope/flat	12m - <16m	16m - <24m	24m - <33m	33m - <100m	>100m	
Downslope >0 - 5°	15m - <21m	21m - <29m	29m - <41m	41m - <100m	>100m	
FRESHWATER WETLAND (treated as Scrub)						
Upslope/flat	10m - <13m	13m - <19m	19m - <27m	27m - <100m	>100m	
Downslope >0 - 5°	11m - <15m	15m - <22m	22m - <31m	31m - <100m	>100m	
LOW HAZARD (treated as Rainforest)						
Upslope/flat	8m - <11m	11m - <16m	16m - <23m	23m - <100m	>100m	
Downslope >0 - 5°	10m - <14m	14m - <20m	20m - <29m	29m - <100m	>100m	

#### 3.2.3 Emergency Access/Egress

Emergency access/egress relates to the provision of safe access, egress and defendable spaces for emergency services. It also relates to emergency management arrangements such as procedures and routines for evacuation and consideration of safe havens.

Specific management and evacuation plans may be required at a later stage especially where SFPP developments such as schools are proposed. Additionally, emergency management arrangements may need to be discussed with the RFS specifically in regard to the capacity of existing resources to service the Precinct.

For this Precinct, the provision of a simple layout for a perimeter road with frequent direct access to the internal road system will provide easy and rapid access/egress in the case of an emergency. In addition, the perimeter road should radiate away from the bushfire hazard. Specifications for public roads and property access roads are outlined in the following sections.

#### Public roads

Public roads include both the perimeter road and the internal road system. The intent is to provide safe operational access to structures and water supply for emergency services personnel, while residents are seeking to evacuate from an area. Key requirements include size (safe/efficient access/egress) and suitable location of water supply points (such that they are readily accessible during bushfire events). Internal roads must comply with the widths specified in *AS2890.2-2002* reproduced in Table 3 below.

**Table 3 Internal Road Specifications** 

Curve Radius (inside edge) (metres)	Swept path (metres width)	Single lane (metres width)	Two way (metres width)
<40	3.5	4.5	8.0
40-69	3.0	3.9	7.5
70-100	2.7	3.6	6.9
>100	2.5	3.5	6.5

Perimeter road requirements are identified below and full specifications are included in Appendix 1;

#### (i) Location:

The perimeter road which lies between (or within) the Asset Protection Zone and the boundary of the allotments. A perimeter road should be the preferred option where possible.

#### (ii) Purpose:

- provide fire fighters with easier access to structures, allowing more efficient use of fire fighting resources;
- provide a safe retreat for fire fighters; and
- provide a clear control line from which to conduct hazard reduction or back burning operations.

#### (iii) Specifications:

- The perimeter road should preferably provide 2 way access (carriageway 8 metres kerb to kerb).
- Comply with the design specifications relating to slope, capacity etc identified in PBP 2006 (reproduced in Appendix 1)

#### **Property Access**

PBP 2006 states that property access is access from the public road system onto private land and to the habitable building by fire fighters. The intent is to provide safe access to/from the public road system for fire fighters providing property protection during a bushfire and for occupants faced with evacuation.

Property access road requirements are identified below and full specifications are included in Appendix 2.

- Short access roads are preferable; therefore buildings should be located as close as possible to the public road system.
- No access requirements apply to an urban development where the furthest part of the building is no farther than 70m (unobstructed) from the public road system.
- Any building located more than 200m from a public through road must provide one alternative property access road.
- Access roads should have a minimum width of 4 meters.

#### 3.2.4 Supply of Services

The purpose of this measure is to provide adequate supply of water for the protection of buildings during and after the passage of a bushfire, and to locate gas and electricity services so as not to contribute to the risk of fire to a building.

Water supply to the site should be provided via a ring main system. The ring main system must be of sufficient pressure and fire hydrants located to comply with AS 2419.1-2005 Fire Hydrant Installations (SAI Global, 2005).

If the reticulated water supply is unable to attain the required pressure, then a dedicated static water supply reserve must be created and maintained. The quantity of water required is determined on the basis of lot size and density and is shown in Table 4 below.

**Table 4 Static Water Requirements** 

Development Type	Water Requirements
Residential Lots (<1,000m <sup>2</sup> )	5,000 l/lot
Rural-residential Lots (1,000m <sup>2</sup> - 10,000 m <sup>2</sup> )	10,000 l/lot
Large Rural/Lifestyle Lots (>10,000m²)	20,000 l/lot

Electricity and gas services should be located such that they do not pose a hazard to surrounding bushland and buildings, or provide an obstacle for emergency service personnel. Ideally they would be located underground. Overhead powerlines must undergo regular inspection to ensure that no part of a tree is closer than the distances set out in 'Vegetation safety clearances' issued by energy Ausgrid (*NS179* 2010)

## 4 Management Requirements

The best bushfire mitigation measures and design can be undone by poor landscaping and property maintenance. It is recommended that the measures described in Appendix 5 of PBP 2006 be adopted for all lots within 100m of bushland. These measures are equally important for residential, industrial and public zoned lots. A summary of these measures is described below:

#### 4.1.1 APZ Creation/Maintenance

Vegetation within the APZs and any remnants or landscaping within the development area should be managed by the owner of the land in line with the following:

- Tree canopy separation (by at least 2 metres where possible);
- Discontinuous shrub layer (clumps or islands of shrubs not rows);
- Vertical separation between vegetation stratums;
- Tree canopies not overhanging structures;
- Management and trimming of trees and other vegetation in the vicinity of power lines and tower lines in accordance with the specifications in "Vegetation Safety Clearances" issued by Ausgrid (NS179, April 2010);
- Retain low ground covers:
  - o Mowing / brush cutting / slashing during the summer months;
- Use of non-combustible mulch e.g. stones.

Where landscaping is to include plantings, local providence stock is recommended. Emphasis should be placed on species that are less flammable, particularly in close proximity to any buildings.

#### 4.1.2 Vegetation Management

Landscaping around buildings should adhere to the following:

- maintaining a clear area of low cut lawn or pavement adjacent to the house;
- keeping areas under fences, fence posts and gates and trees raked and cleared of fuel;
- utilising non-combustible fencing and retaining walls
- breaking up the canopy of trees and shrubs with defined garden beds;
- organic mulch should not be used in bush fire prone areas and non flammable material should be used as ground cover, eg Scoria, pebbles, recycled crushed bricks.
- planting trees and shrubs such that:
  - the branches will not overhang the roof;
  - o the tree canopy is not continuous; and
  - there is a windbreak in the direction from which fires are likely to approach.

#### 4.1.3 Building Maintenance

- removal of material such as litter from the roof and gutters;
- ensure painted surfaces are in good condition with decaying timbers being given particular attention to prevent the lodging of embers within gaps;
- check pumps and water supplies are available and in working order;
- driveways are in good condition with trees not being too close and forming an obstacle during smoky conditions;
- check roof lines for broken tiles or dislodged roofing materials;

- screens on windows and doors are in good condition without breaks or holes in flyscreen material and frames are well fitting into sills and window frames;
- drenching or spray systems are regularly tested before the commencement of the fire season;
- hoses and hose reels are not perished and fittings are tight and in good order;
- doors are fitted with draught seals and well maintained; and
- woodpiles, chemical storage, sheds and other combustible materials are located downslope and well away from buildings.

#### 4.2 PROTECTED VEGETATION

Vegetation within the riparian corridor, Air Services Lands and a number of neighbourhood parks will be retained and in some cases supplemented by revegetation. Vegetation that is retained or regenerated is to be managed for biodiversity protection, and as such APZs are not permitted within these areas. Further, fire is an important ecological process, and must be integrated with long term environmental management. As such, it is recommended that a conservation and bushfire management plan be prepared for these areas prior to any construction.

The main factors contributing to bushfire management relate to;

- Fire frequency
- Fire seasonality
- Fire intensity

It is important to ensure that fire regimes are varied spatially across the site, and temporally at any one point, the objectives being;

- 1. Ensuring a variety of interfire periods are present across the site
- 2. Ensuring that the season, intensity and frequency of burns are varied at any one area

This is referred to as mosaic management and is aimed at ensuring a diversity of life cycles are present across the site and that a homogenous fire regime is avoided that may benefit certain species at the expense of others.

#### 4.2.1 Fire Frequency

Fire frequency is usually presented as interfire periods. The minimum interfire period is the minimum amount of time between fires that will enable sufficient recruitment and recharge of seedbanks. Maximum interfire period refers to the maximum amount of time between fires before senescence may begin. Table 5 below provides the recommended maximum and minimum fire intervals for the vegetation communities within the study area. Successive fires at the minimum recommended fire interval may have a severe impact on species diversity, therefore, fire regimes erring towards the maximum interval are recommended.

Any areas within the precinct that will be actively regenerated should be excluded from fire for a minimum of 15 years to allow for the development of a soil seed bank. In addition, Prescribed Burning is not permitted in vegetation adjacent to South Creek within 20 m (NSW RFS, 2006b).

**Table 5 Recommended Interfire Periods** 

Keith (2004) Classification	Minimum Fire Interval	Maximum Fire Interval	Source
Grassy Woodland	5 years	40years	DEC 2004 "Guidelines for Ecologically Sustainable Fire Management. NSW NP&WS
Shrubby Dry Sclerophyll Forests	7 years	30 years	DEC 2004 "Guidelines for Ecologically Sustainable Fire Management. NSW NP&WS
Wet Sclerophyll Forests	25 years	60 years	DEC 2004 "Guidelines for Ecologically Sustainable Fire Management. NSW NP&WS
Forested Wetland	7 years	25 years	DEC 2004 "Guidelines for Ecologically Sustainable Fire Management. NSW NP&WS
Freshwater Wetland	6 years	35 years	DEC 2004 "Guidelines for Ecologically Sustainable Fire Management. NSW NP&WS

#### 4.2.2 Fire Seasonality

Fire seasonality needs to integrate with the lifecycles of native species, and preferably be counter to the requirements of exotic species. As such ecological burns are recommended between the periods of August and January to coincide with native plant life cycles (DEC 2005). However, due to bushfire danger periods it may not be practical to burn over the summer months, hence the window of opportunity narrows to August – November. Occasional autumn burns may also be implemented.

Burning may also be complemented with slashing of grasses, preferably immediately prior to flowering of exotic annual grasses.

#### 4.2.3 Fire Intensity

Hotter burns are preferable as they may encourage native species over exotic species. However, this will be significantly limited by the amount of fuel available for burning and constraints on burning during the hotter months. More moderate burns are recommended for steeper slopes to reduce the potential for exposure of mineral earth and subsequent erosion.

## 5 Planning Controls

Based on the recommendations contained within PBP 2006 the following planning principles are recommended for rezoning the Precinct;

- Provision of a perimeter road along the development and bushfire hazard interface with two way access which delineates the extent of the intended development;
- Provision, at the development and bushland interface, for the establishment of adequate asset protection zones for future development;
- Ensure asset protection zones are not placed on environmentally sensitive land including vegetated non-certified land;
- Ensuring minimum residential lot depths to accommodate asset protection zones for lots on the bushfire hazard interface (as shown on Figure 3);
- Minimising the perimeter of the area of land, interfacing the hazard which may be developed;
- Introduce controls which avoid placing inappropriate developments<sup>1</sup> in hazardous areas; and
- Introduce controls on the placement of combustible materials in asset protection zones.

\_

<sup>&</sup>lt;sup>1</sup> PBP specifies a number of controlling development types which may start bushfires or are a potential hazard to adjacent areas. They include power generating works, sawmills fuel depots and the like.

## 6 Indicative Layout Plan Assessment

The preliminary draft indicative layout plan for the Marsden Park Precinct – Indicative Layout Plan – dated 8 March 2012 (herein referred to as the ILP), can be seen in Figure 1. The ILP is meant as a preliminary draft to show the feasibility of the proposed zonings and may change prior to lodgement of the DA. Section 6.1 assesses the required APZs based on the ILP and Section 6.2 assesses the ILPs ability to meet the planning principles of PBP (NSW RFS 2006b).

#### 6.1 APZ ASSESSMENT OF THE ILP

An assessment of the APZ requirements of PBP (NSW RFS 2006b) has been undertaken being a critical factor in the protection of future development but also in relation to understanding the impact on development yield. The APZ assessment is based on the assessment methodology of PBP in combination with the bushfire hazard assessment outline for the precinct (Section 2) as well as confirmation from the project team concerning the management framework for retained lands. Specifically it addresses the bushfire hazard that is likely given the areas of vegetation that will be retained or conversely, revegetated or rehabilitated under the proposed ILP (including for Riparian Zones and the like).

The APZ assessment is shown on Figure 3. All the APZs applied are standard residential setbacks apart from 1 proposed school site where SFPP sized APZs have been applied. In general terms, areas of forest vegetation (remnant or planned) have had 20m and 25m APZs specified and areas of woodland vegetation 10m and 15m.

#### 6.2 CONFORMANCE TO THE PLANNING PRINCIPLES OF PBP

The following table assesses the ILPs ability to meet the planning principles of PBP (NSW RFS 2006b)

Table 6 Planning principles of PBP and the ILP

Planning Principals of PBP (NSW RFS 2006b)	ILP Assessment
Provision of a perimeter road with two way access which delineates the extent of the intended development	The precinct has the capacity to provide for perimeter roads with two way access particularly delineating the development and bushfire hazard interface. The draft ILP meets this requirement and provides perimeter roads for interface areas.  The ILP does not indicate the intended road widths. However there is sufficient room to allow the perimeter road to be two way and a minimum 8 meters kerb to kerb width required under PBP 2006 for emergency access/egress.  The ILP shows many roads providing access/egress to and from the precinct in all directions. Many alternate escape routes exist if any roads are cut off by fire or blocked by traffic. This access and egress to and from the precinct is considered adequate.

Planning Principals of PBP (NSW RFS 2006b)	ILP Assessment
	Internal access throughout the precinct is adequate as the roads are through roads with no dead ends. In addition, there are multiple access/egress routes within the sections of the ILP for the precinct providing adequate alternative access/egress if roads are cut off by fire or blocked by traffic.
	There are a number of road crossings proposed over Creeks. The design of these crossings will need to be in accordance with PBP 2006 guidelines for internal roads and bridges i.e. bridges clearly indicate load rating and pavements and bridges are capable of carrying a load of 15 tonnes.
Provision, at the urban bushland interface, for the establishment of adequate	It is anticipated that in most situations, the required APZs can be wholly contained within the perimeter road easement and standard lot setbacks (6 metres).
asset protection zones for future housing	Figure 3 displays the APZ assessment for the draft ILP and shows that adequate APZs can be provided for the draft ILP.
Specifying minimum residential lot depths to accommodate asset protection zones for lots on perimeter roads	The size of each zoning parcel is more than adequate to accommodate the required APZs. Minimum lot depths are not specifically known at this stage, however, lots should be developed to allow for the incorporation of the required APZs. This appears possible based on the ILP provided.
Minimising the perimeter of the area of land, interfacing the hazard, which may be developed	The ILP incorporates a simple design with the development/hazard interface generally following straight lines to minimise the interface.
Introduction of controls which avoid placing	The ILP does not propose any inappropriate development in hazardous areas.
inappropriate developments in hazardous areas	One school site is proposed however the site in question has the capacity to meet the requirements of PBP, such as APZs.
	No industrial areas are proposed by the ILP.
Introduction of controls on the placement of combustible materials in asset protection zones.	For the most part, the bulk of APZ areas will be located within the proposed road network. The remainder of the APZ areas will need to be identified and a planning provision established to ensure they area created and maintained according to RFS guidelines. 88b instruments are commonly used to facilitate this outcome.

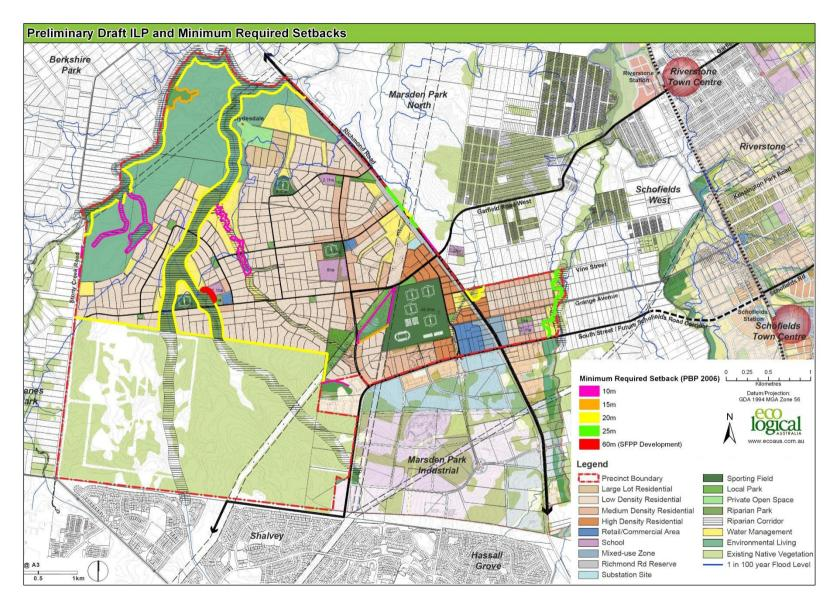


Figure 3 Indicative Layout Plan and APZ Assessment

© ECO LOGICAL AUSTRALIA PTY LTD

## Development Staging

The staging of any development should be considered from a bushfire perspective such as to minimise the risks to the development during construction. Ideally, lots fronting the bushland interface would be developed first and APZs established upfront.

Where relevant (i.e. adjacent to bushland), temporary APZs should be established around each stage of the development and identified in a section 88b instrument, which would then cease once the adjacent stage of the development is undertaken. APZ widths could be identified on a site basis, based on the hazard assessment map (Figure 2) which corresponds directly with the APZ categories identified in Table 1.

As the bushfire hazard will change during various stages of development, due to the creation of new vegetation, removal of old vegetation and creation of new lots, 'Bushfire Prone Area' mapping (BPA mapping), the trigger for assessment under the EP&A Act and the RF Act will also change. It is recommended that Council review BPA mapping periodically as the development progresses to reflect changes to bushfire hazard.

### Conclusions

Bushfire hazard has been assessed across the Precinct and found to be low-moderate, based on the gentle slopes and low fuel accumulation of the vegetation present. On the basis of this assessment and review of the draft ILP including proposed areas for vegetation rehabilitation, indicative APZ requirements have been mapped across the Precinct. The ILP has the capacity to provide for these required APZs.

A number of strategies have been provided in the form of planning controls such that the risk from bushfire can be minimised and further that the approvals process can be streamlined. Further, it has been found that development is indeed possible at the subject site from a bushfire planning perspective.

The main strategies suggested include:

- Ensure adequate setback from current and future bushfire prone vegetation (APZs);
- Consider the special requirements for SFPP development and place this development away from the bushfire hazard where possible;
- Integrate non combustible infrastructure within APZs such as roads, easements and parking areas. The majority of APZs will be able to be contained within perimeter roads and front yard setbacks;
- Ensure adequate access and egress from the site through a well designed road system;
- Consider the adequacy of water supply and the delivery of other services (gas and electricity);
- Provide temporary APZs during any staged development;
- Provide for effective and ongoing management of APZs; and
- Consider construction standards (AS3959-2009) with any proposed residential developments.

The preliminary draft ILP (8/3/2012) has been assessed and overall the ILP is considered to be well designed in terms of bushfire protection.

- Most APZs can be wholly contained within the perimeter road easement and standard residential setbacks (6 metres).
- Access is good, with sufficiently wide two way roads and many alternate options for emergency access and egress both to/from the precinct and within the precinct.
- Schools are located a sufficient distance from the bushfire hazard and SFPP requirements can be provided for.
- The residential/bushland interface has been minimised where possible.

In conclusion, the assessment in this report has demonstrated that the ILP can meet the requirements of PBP 2006. Further, detailed bushfire assessments will be required to facilitate the development approvals process if the proposed rezoning is approved and proceeds to subdivision stage.

## References

Ausgrid (2010) "Vegetation Safety Clearances" (NS179).

Keith (2004) Ocean Shores to Desert Dunes. Department of Environment and Conservation. Hurstville NSW.

NSW RFS, (2006a). Planning for Bushfire Protection. A guide for Councils, Planners, Fire Authorities and Developers. NSW Rural Fire Service

NSW RFS (2006b). The Bush Fire Environmental Assessment Code for New South Wales.

SAI Global (1994). AS 2419.1-1994 Fire Hydrant Installations.

SAI Global (2009). AS3959-2009 Construction of Building in Bushfire Prone Areas.

# Appendix 1 – PBP 2006 Public Road Specifications

Performance Criteria	Acceptable solutions
The intent may be achieved	·
where:	
firefighters are provided with safe all weather access to structures (thus allowing more efficient use of firefighting resources)	public roads are two-wheel drive, all weather roads.
public road widths and design that allow safe access for firefighters while residents are evacuating an area	<ul> <li>urban perimeter roads are two-way, that is, at least two traffic lane widths (carriageway 8 metres minimum kerb to kerb), allowing traffic to pass in opposite directions. Non perimeter roads comply with Table 4.1 – Road widths for Category 1 Tanker (Medium Rigid Vehicle).</li> <li>the perimeter road is linked to the internal road system at an interval of no greater than 500 metres in urban areas.</li> <li>traffic management devices are constructed to facilitate access by emergency services vehicles.</li> <li>public roads have a cross fall not exceeding 3 degrees.</li> <li>all roads are through roads. Dead end roads are not recommended, but if unavoidable, dead ends are not more than 200 metres in length, incorporate a minimum 12 metres outer radius turning circle, and are clearly sign posted as a dead end and direct traffic away from the hazard.</li> <li>curves of roads (other than perimeter roads) are a minimum inner radius of six metres and minimal in number, to allow for rapid access and egress.</li> <li>the minimum distance between inner and outer curves is six metres.</li> <li>maximum grades for sealed roads do not exceed 15 degrees and an average grade of not more than 10 degrees or other gradient specified by road design standards, whichever is the lesser gradient.</li> <li>there is a minimum vertical clearance to a height of four metres above the road at all times.</li> </ul>
the capacity of road surfaces and bridges is sufficient to carry fully loaded firefighting vehicles.	the capacity of road surfaces and bridges is sufficient to carry fully loaded firefighting vehicles (approximately 15 tonnes for areas with reticulated water, 28 tonnes or 9 tonnes per axle for all other areas). Bridges clearly indicate load rating.
roads that are clearly sign- posted (with easily distinguishable names) and buildings/properties that are clearly numbered.	<ul> <li>public roads greater than 6.5 metres wide to locate hydrants outside of parking reserves to ensure accessibility to reticulated water for fire suppression.</li> <li>public roads between 6.5 metres and 8 metres wide are No Parking on one side with the services (hydrants) located on this side to ensure accessibility to reticulated water for fire suppression.</li> </ul>

there is clear access to reticulated water supply	<ul> <li>public roads up to 6.5 metres wide provide parking within parking bays and locate services outside of the parking bays to ensure accessibility to reticulated water for fire suppression.</li> <li>one way only public access roads are no less than 3.5 metres wide and provide parking within parking bays and locate services outside of the parking bays to ensure accessibility to reticulated water for fire suppression.</li> </ul>
parking does not obstruct the minimum paved width	<ul> <li>parking bays are a minimum of 2.6 metres wide from kerb edge to road pavement. No services or hydrants are located within the parking bays.</li> <li>public roads directly interfacing the bushfire hazard vegetation provide roll top kerbing to the hazard side of the road.</li> </ul>

## Appendix 2 – PBP 2006 Property Access Specifications

Performance Criteria	Acceptable solutions
The intent may be achieved where:	·
access to properties is provided in recognition of the risk to fire fighters and/ or evacuating occupants.	at least one alternative property access road is provided for individual dwellings (or groups of dwellings) that are located more than 200 metres from a public through road
the capacity of road surfaces and bridges is sufficient to carry fully loaded firefighting vehicles.     all weather access is provided.     road widths and design enable safe access for vehicles	<ul> <li>bridges clearly indicate load rating and pavements and bridges are capable of carrying a load of 15 tonnes</li> <li>roads do not traverse a wetland or other land potentially subject to periodic inundation (other than a flood or storm surge).</li> <li>a minimum carriageway width of four metres for rural-residential areas, rural landholdings or urban areas with a distance of greater than 70 metres from the nearest hydrant point to the most external part of a proposed building (or footprint).</li> <li>Note: No specific access requirements apply in a urban area where a 70 metres unobstructed path can be demonstrated between the most distant external part of the proposed dwelling and the nearest part of the public access road (where the road speed limit is not greater than 70kph) that</li> </ul>
	<ul> <li>supports the operational use of emergency firefighting vehicles (i.e. a hydrant or water supply).</li> <li>in forest, woodland and heath situations, rural property access roads have passing bays every 200 metres that are 20 metres long by two metres wide, making a minimum trafficable width of six metres at the passing bay.</li> <li>a minimum vertical clearance of four metres to any overhanging obstructions, including tree branches.</li> <li>internal roads for rural properties provide a loop road around any dwelling or incorporate a turning circle with a minimum 12 metre outer radius.</li> <li>curves have a minimum inner radius of six metres and are minimal in number to allow for rapid access and egress.</li> <li>the minimum distance between inner and outer curves is six metres.</li> <li>the crossfall is not more than 10 degrees.</li> <li>maximum grades for sealed roads do not exceed 15 degrees and not more than 10 degrees for unsealed roads.</li> </ul>
	Note: Some short constrictions in the access may be accepted where they are not less than the minimum (3.5m), extend for no more than 30m and where the obstruction cannot be reasonably avoided or removed. The gradients applicable to public roads also apply to community style development property access roads in addition to the above.  • access to a development comprising more than three dwellings have formalised access by dedication of a road and not by right of way.



#### **HEAD OFFICE**

Suite 4, Level 1 2-4 Merton Street Sutherland NSW 2232 T 02 8536 8600

#### **CANBERRA**

F 02 9542 5622

Level 2 11 London Circuit Canberra ACT 2601 T 02 6103 0145 F 02 6103 0148

#### **COFFS HARBOUR**

35 Orlando Street Coffs Harbour Jetty NSW 2450 T 02 6651 5484 F 02 6651 6890

#### **PERTH**

Suite 1 & 2 49 Ord Street West Perth WA 6005 T 08 9227 1070 F 08 9322 1358

#### **DARWIN**

16/56 Marina Boulevard Cullen Bay NT 0820 T 0488 050 916

#### **SYDNEY**

Level 6 299 Sussex Street Sydney NSW 2000 T 02 8536 8650 F 02 9264 0717

#### **NEWCASTLE**

Suite 17, Level 4 19 Bolton Street Newcastle NSW 2300 T 02 4910 0125 F 02 4910 0126

#### **ARMIDALE**

92 Taylor Street Armidale NSW 2350 T 02 8081 2681 F 02 6772 1279

#### WOLLONGONG

Suite 204, Level 2 62 Moore Street Austinmer NSW 2515 T 02 4201 2200 F 02 4268 4361

#### ST GEORGES BASIN

8/128 Island Point Road St Georges Basin NSW 2540 T 02 4443 5555 F 02 4443 6655

#### **NAROOMA**

5/20 Canty Street Narooma NSW 2546 T 02 4476 1151 F 02 4476 1161

#### **MUDGEE**

Unit 1, Level 1 79 Market Street Mudgee NSW 2850 T 02 4302 1230 F 02 6372 9230

#### **GOSFORD**

Suite 5, Baker One 1-5 Baker Street Gosford NSW 2250 T 02 4302 1220 F 02 4322 2897